



**GENERAL NOTES** 

 ALL GENERAL SITE INFORMATION AND CONDITIONS COMPILED FROM ARCHITECT'S AND ENGINEER'S PLANS AND SURVEYS.
 DO NOT SCALE THIS DRAWING.

3. REPORT ANY DISCREPANCIES PRIOR TO

COMMENCING WORK. NO RESPONSIBILITY IS BORN BY THE LANDSCAPE ARCHITECT FOR UNKNOWN SUBSURFACE CONDITIONS.

REINSTATE ALL AREAS AND ITEMS DAMAGED AS A RESULT OF CONSTRUCTION ACTIVITIES

TO THE SATISFACTION OF THE LANDSCAPE

- ARCHITECT.

  5. DRAWING MAY NOT BE USED FOR
  CONSTRUCTION UNTIL SIGNED BY
  LANDSCAPE ARCHITECT AS ISSUED FOR
- CONSTRUCTION.

  6. THE ACCURACY OF THE POSITION OF UTILITIES IS NOT GUARANTEED.
- 7. INDIVIDUAL UTILITY CO. MUST BE CONTACTED FOR CONFIRMATION OF UTILITY EXISTENCE AND LOCATION PRIOR TO DIGGING.
- 8. THIS DRAWING IS AN INSTRUMENT OF SERVICE AND REQUIRES THE PERMISSION OF THE LANDSCAPE ARCHITECT FOR USE. COPYRIGHT IS RESERVED BY THE LANDSCAPE ARCHITECT, DAVID M. LASHLEY.

3 2023-07-28 Issued for rezoning 2 2023-03-10 Issued for rezoning

1 2023-02-27 Updated site plan as per client

NO. DATE

SEAL:

ORTH:

DESCRIPTION



202, 950 GLADSTONE AVENUE OTTAWA, ON K1Y 3E6

T 613 233 8579 x102
F 613 233 4051

W LashleyLA.com
E Mail@LashleyLA.com

## PROJECT:

## 359 KENT STREET

359 KENT STREET, OTTAWA, ONTARIO, K2P2M8

TAGGART REALTY MANAGEMENT

## DRAWING TITLE:

LANDSCAPE PLAN

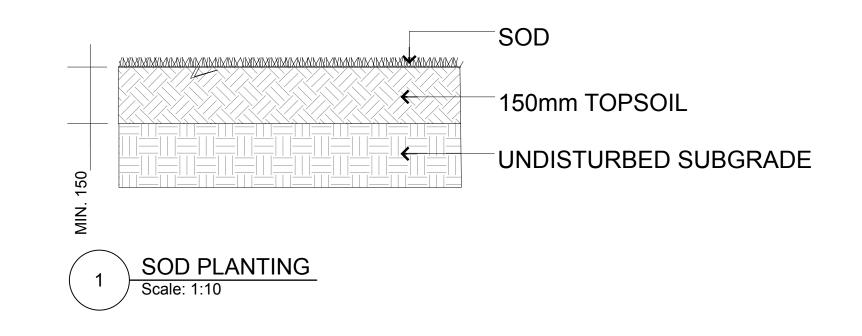
DATE: 2023.02.15

DRAWN SCALE: AS SHOWN

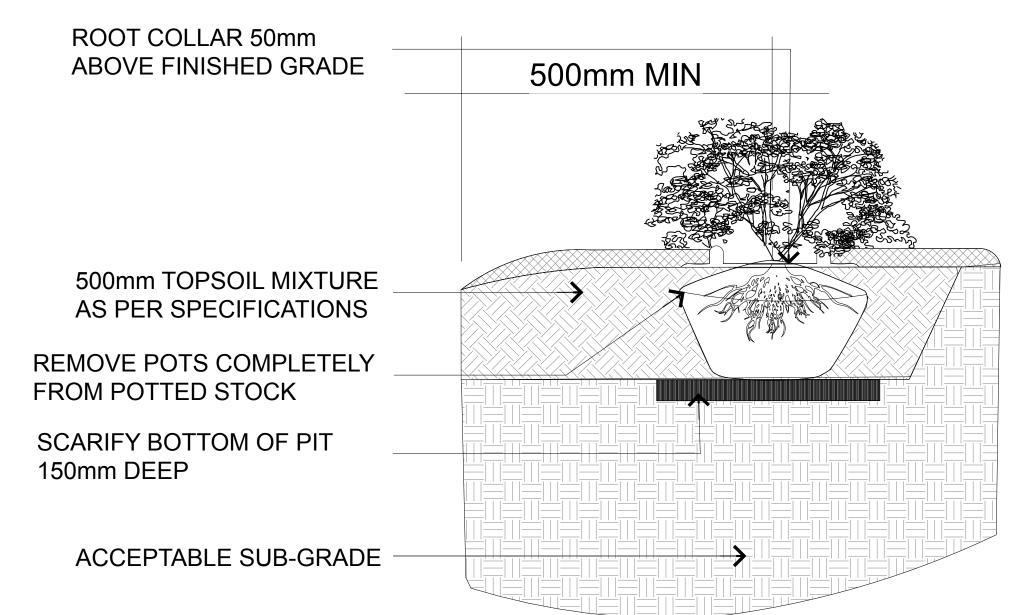
DRAWN BY: SX

LA PROJECT NO.: 21819-1

REV NO.:

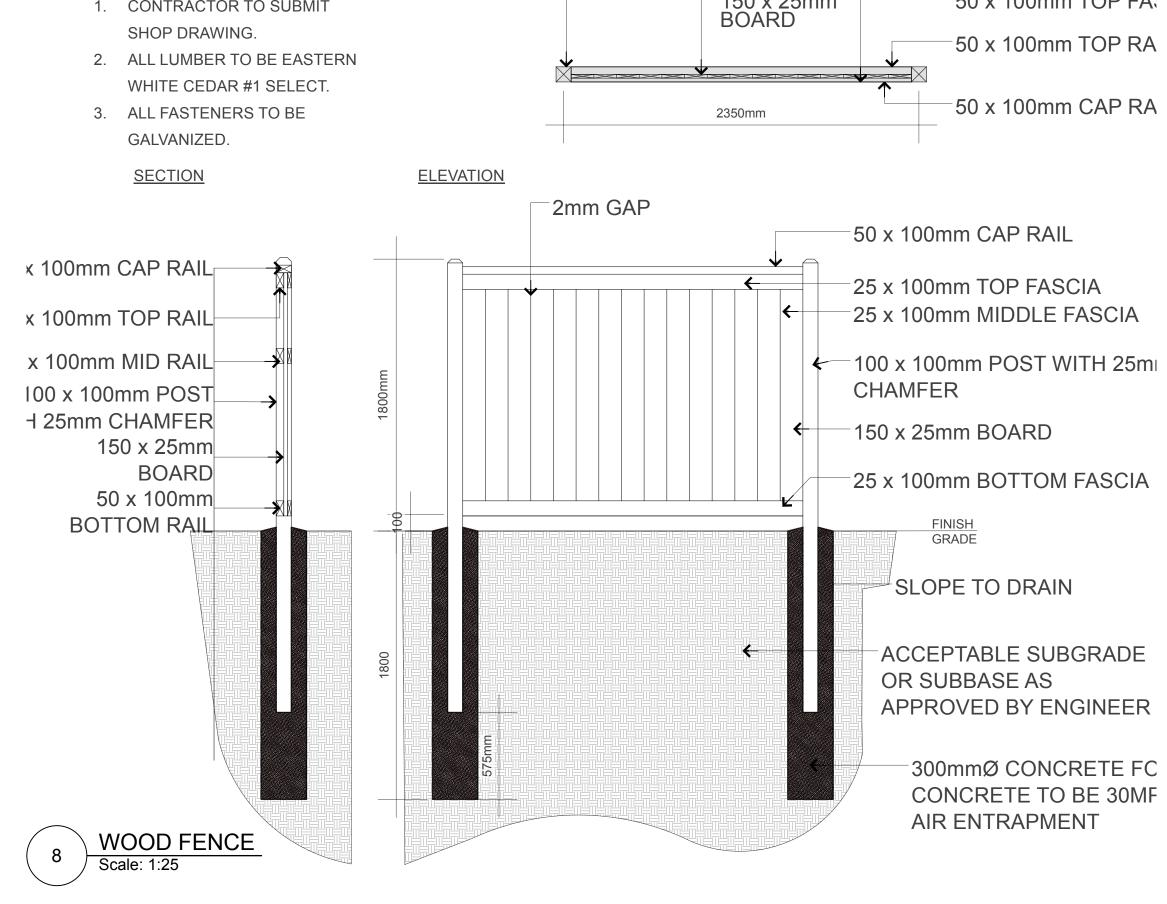


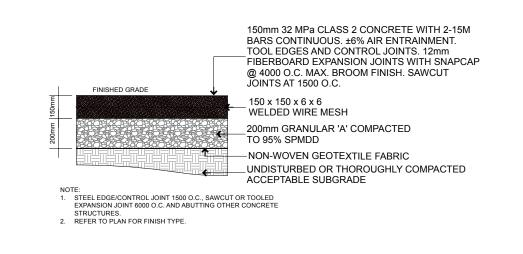
SHRUB PLANTING



NOTES: PRUNE DAMAGED OR OBJECTIONABLE BRANCHES. FOLLOW PROPER HORTICULTURAL PRACTICE.

COVER ENTIRE BED WITH 100mm DEPTH MULCH. PULL BACK MULCH FROM BASE OF SHRUBS. ENSURE THAT MULCH COVERS ALL EXPOSED SOIL.



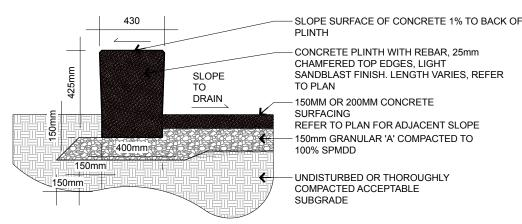


**CONIFEROUS TREE PLANTING** 

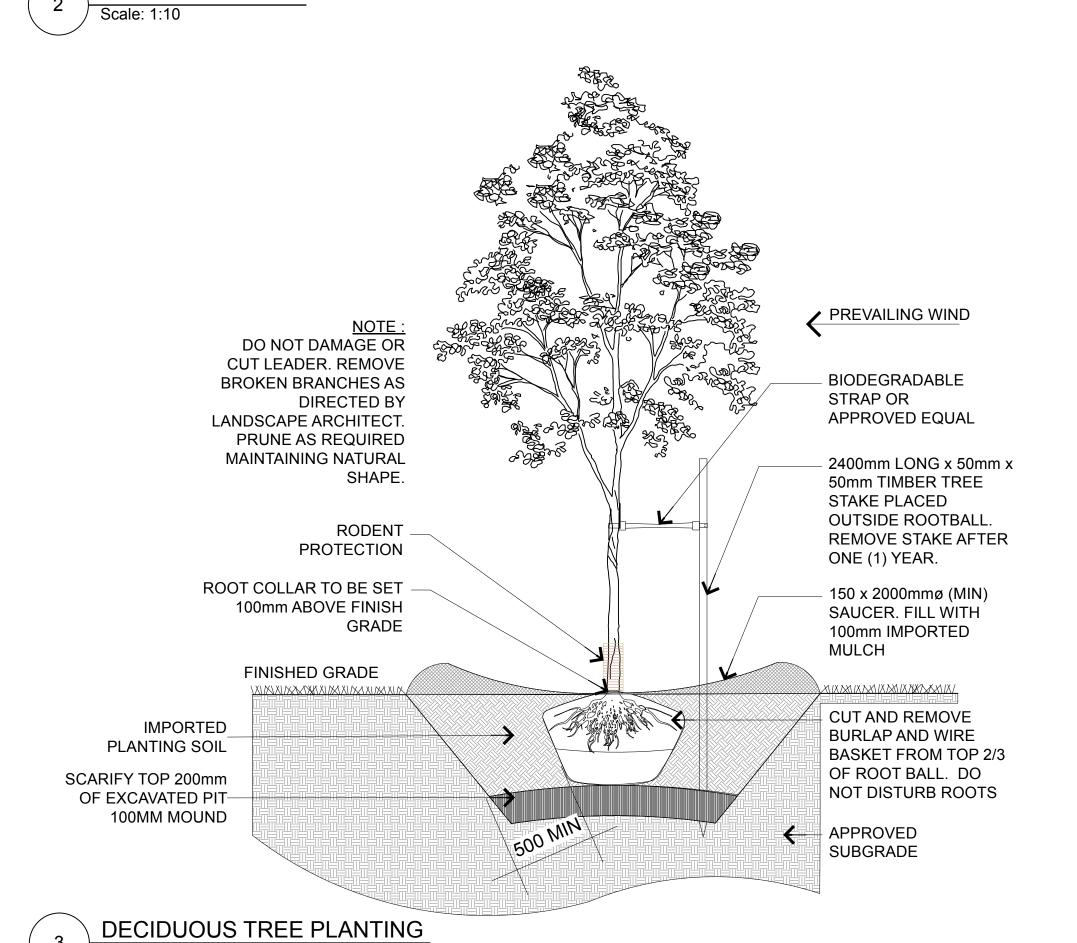
Scale: 1:25

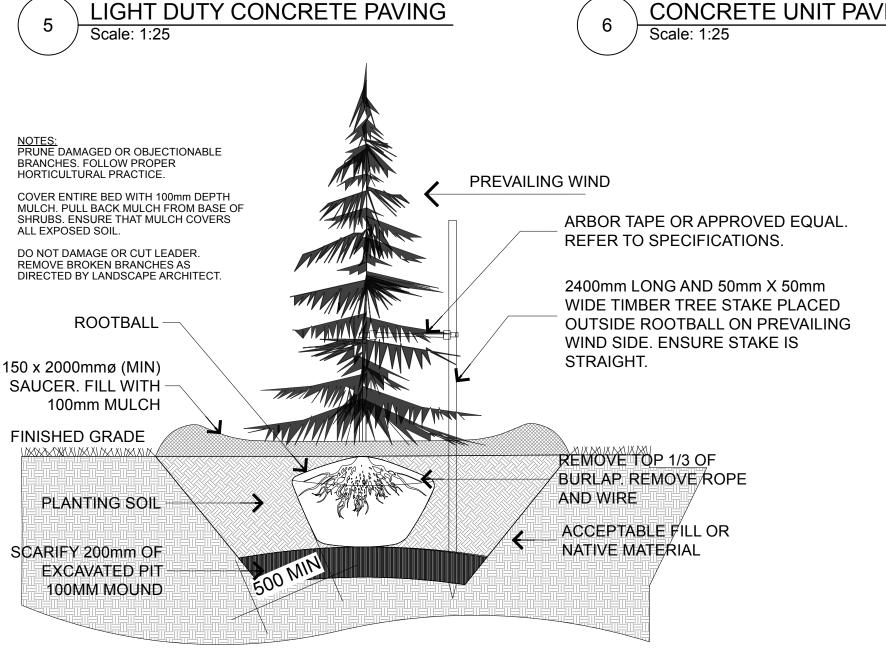
BRUSH JOINTS WITH POLYMERIC SAND TYPE 1 PRECAST CONCRETE PAVER 25mm SAND SETTING BED GRANULAR 'A' COMPACTED TO 100% SPMDD UNDISTURBED OR THOROUGHLY COMPACTED ACCEPTABLE SUBGRADE NOTE: ALL SURFACES TO BE THOROUGHLY BROOM CLEANED





**CONCRETE SEATING WALL** Scale: 1:25





LASHLE' +ASSOCIATES LANDSCAPE ARCHITECTURE PROJECT:

DATE

KEY PLAN, NTS

ARCHITECT.

DIGGING.

CONSTRUCTION.

**GENERAL NOTES** 

1. ALL GENERAL SITE INFORMATION AND

2. DO NOT SCALE THIS DRAWING.

CONDITIONS COMPILED FROM ARCHITECT'S

AND ENGINEER'S PLANS AND SURVEYS.

B. REPORT ANY DISCREPANCIES PRIOR TO COMMENCING WORK. NO RESPONSIBILITY

IS BORN BY THE LANDSCAPE ARCHITECT

FOR UNKNOWN SUBSURFACE CONDITIONS.

. REINSTATE ALL AREAS AND ITEMS DAMAGED

AS A RESULT OF CONSTRUCTION ACTIVITIES

TO THE SATISFACTION OF THE LANDSCAPE

LANDSCAPE ARCHITECT AS ISSUED FOR

CONTACTED FOR CONFIRMATION OF UTILITY

. DRAWING MAY NOT BE USED FOR

CONSTRUCTION UNTIL SIGNED BY

6. THE ACCURACY OF THE POSITION OF

EXISTENCE AND LOCATION PRIOR TO

B. THIS DRAWING IS AN INSTRUMENT OF

COPYRIGHT IS RESERVED BY THE

SERVICE AND REQUIRES THE PERMISSION

OF THE LANDSCAPE ARCHITECT FOR USE.

LANDSCAPE ARCHITECT, DAVID M. LASHLEY.

UTILITIES IS NOT GUARANTEED. '. INDIVIDUAL UTILITY CO. MUST BE

359 KENT STREET

DESCRIPTION

202, 950 GLADSTONE AVENUE OTTAWA, ON K1Y 3E6

T 613 233 8579 x102

W LashleyLA.com
E Mail@LashleyLA.com

F 613 233 4051

359 KENT STREET, OTTAWA, ONTARIO, K2P2M8

TAGGART REALTY MANAGEMENT

DRAWING TITLE:

DETAIL

2023.02.15 **DRAWING NO.:** DRAWN SCALE: AS SHOWN LA PROJECT NO.: 21819-1 REV NO.:

