

This document is presented in the language it was provided. Ce document est présenté dans la langue dans laquelle il a été fourni.

Committee of Adjustment

Received | Reçu le

2024-11-29

City of Ottawa | Ville d'Ottawa

Comité de dérogation

Dendron Forestry Services

Tree Information Report

Submitted as part of Committee of Adjustment Application to the City of Ottawa

Date of Report: November 20, 2024

Property Address: 320 River Road

Prepared for: Issam Kndakji; ikndakji@gmail.com

Prepared by: Kevin Myers, ISA Certified Arborist®; kevin.myers@dendronforestry.ca

Date of Site Visit: November 15, 2024

This Report must be read in its entirety, including the Assumptions and Limiting Conditions.

Purpose of the Report

The purpose of this report is to provide the client with a detailed description of all protected trees on site as per the City of Ottawa's Tree Protection By-law No. 2020-340. This report is part of a Committee of Adjustment application to the City of Ottawa and considers the impact that the proposed development will have on the trees. The assessment of the suitability of tree retention is based on the information provided at the time of report preparation which includes:

- Survey by Farley, Smith & Denis Surveying Ltd., dated July 3, 2024
- Site plan by Miroca Design Inc., dated November 2024

This assessment does not consider additional factors that could influence tree retainability such as:

- site grading, and requirement for retaining walls and/or swales
- installation of services for the new units
- capping of existing water and sewer services
- · installation of gas lines for the new units
- site access

The potential for retaining those tree(s) identified for retention in this report may change as more information on the site-specific construction details is provided during the building permitting phase. For those trees that are recommended for retention, mitigation measures are provided to reduce the impact during construction. It should be noted that the construction phase includes all site works that could impact trees, from the capping of services at the beginning to the final landscaping steps at the end.

While a rationale for removing trees may be provided based on document review, this report does not grant permission to remove trees: a permit from the city must be received before removal of distinctive trees can occur.

Methodology

The following materials were reviewed as part of this report:

- Survey
- Site plan
- GeoOttawa tree inventory layer and aerial photography
- Google© Street View imagery various years

A site visit was conducted to collect the following information from each tree classified as protected under the City of Ottawa's Tree Protection By-law No. 2020-340:

- Diameter at breast height (1.3 m from grade)
- Species
- Tree health

Existing site information

The site is currently vacant, with thick grass covering the entire area. There is a large grouping of trees at the rear of the property in three distinct sections. This area includes many protected trees, but is far enough from construction to not be severely impacted if protections are put in place as indicated in the map.

Two lines of Scot's pine (*Pinus sylvestris*) run parallel to the rear property line – these trees range from 20-45cm, are in Fair to Poor condition (many are dead and/or fallen over) and, according to aerial imagery on GeoOttawa, were planted some time between 1965 and 1976.

A line of white pine (*Pinus strobus*) and white spruce (*Picea glauca*) were planted between 1991 and 1999 in front of the Scot's pine. The white pine are in excellent condition and range from 25-50cm DBH; the white spruce are also in good condition, although are slightly less vigorous than the white pine, and range from 17-37cm DBH.

Between these lines of trees is a section of regenerating woody vegetation. Species noted in this area include glossy buckthorn (*Frangula alnus*), Manitoba maple (*Acer negundo*), red maple (*Acer rubrum*), and raspberry (*Rubus idaeus*).

Appendix A is an inventory of all trees that are protected under City of Ottawa Tree Protection (By-law No. 2020-340) on the site and adjacent City property. This includes Distinctive Trees (private trees with a diameter at breast height (dbh) of 30 cm or greater) and city-owned trees of all sizes. It also includes Distinctive Trees on adjacent properties whose Critical Root Zone (CRZ) extend into the subject area. The CRZ is an area around the trunk with a radius equivalent to 10 times the diameter of the trunk. This does not take into account infrastructure such as buildings and asphalt and assumes the tree has no restrictions on root growth.

Proposed development and Tree protection

Trees 1-5 are open-grown oaks with wide, low branching. The trees first appear in aerial imagery from 2002, meaning they are approximately 25 years old. For 25-year-old oaks the trees are quite large, indicating high vigor – this will likely help to lessen the severity of any impacts from construction.

The client has indicated the intention is to retain these trees, and the driveways have been redesigned to lessen disruption to the CRZs. The maximum loss of the defined CRZ is expected for Tree 4, which may lose up to 26% of its rooting zone for the proposed driveway. Roots along the eastern side of each driveway are to be cleanly severed by hand to help faster sealing of the wounds after construction.

It is likely the trees will require pruning, but none are expected to require more than 30% canopy removal to accommodate the proposed buildings and driveways. Any required pruning is to be completed by a certified arborist.

Tree Protection

Prior to any site works, protective fencing should be installed around the Tree Protection Area as indicated in the attached Tree Information Map and maintained until all construction on site has been completed as per the City of Ottawa Tree Protection Specifications (March 2021). **Failure to install and maintain fencing as shown on the attached map may result in fines from the city.**

Within the fenced area, the following tree protection guidelines should be applied:

- Do not change the grade
- Do not store construction material
- Do not operate machinery
- Do not convert to hard surface or change the landscaping
- Do not excavate unless it is a method that has been pre-approved by the City
- Do not place signs, notices or posters to any tree
- Do not damage the root system, trunk, or branches of any tree
- Direct the exhaust away from the tree

The tree protection fencing must be 1.2 m in height and constructed of a rigid or framed material (e.g. modulus – steel, plywood hoarding, or snow fence on a 2"X4" wood frame) with posts 2.4 m apart such that the fence location cannot be altered. All supports must be placed outside of the CRZ and installation must minimize damage to existing roots.



Dendron Forestry Services

If the fenced tree protection area must be reduced to facilitate construction, *one* of the following mitigation measures should be applied:

- Place a layer of 6-12 inches (15 to 30 cm) of woodchip mulch to the area
- Apply ¾ (2 cm) inch plywood, or road mats over a 4+ inch (10 cm) thick layer of the wood chip mulch
- Apply 4-6 inches (10 to 15 cm) of gravel over a taut, staked, geotextile fabric

The undersigned personally inspected the property and issues associated with this report on November 15, 2024. On Behalf of Dendron Forestry Services,

Kevin Myers, MFC, RPF in Training ISA Certified Arborist®, ON-2907A

kevin.myers@dendronforestry.ca

(514) 726-8531

APPENDIX A

TREE INFORMATION TABLE

Tree ¹	Species	DBH (cm)	Ownership ²	Tree condition	Action	Forester recommendation
1	Red oak (Quercus rubra)	57	Subject property	Good	Remove	Remove: in excavation footprint. Tree permit required for removal.
2	Red oak (Quercus rubra)	51	Boundary – 318 River Road	Good	Retain	Retain and protect as per the City of Ottawa Tree Protection Specifications (March 2021). Roots discovered during excavation are to be cleanly severed by hand.
3	Red oak (Quercus rubra)	38,42	Subject property	Good	Retain	Retain and protect as per the City of Ottawa Tree Protection Specifications (March 2021). Roots discovered during excavation are to be cleanly severed by hand.
4	Red oak (Quercus rubra)	52	Subject property	Good	Retain	Retain and protect as per the City of Ottawa Tree Protection Specifications (March 2021). Roots discovered during excavation are to be cleanly severed by hand.
5	Red oak (Quercus rubra)	50 (estimate)	Subject property	Good: some included bark at main union	Retain	Retain and protect as per the City of Ottawa Tree Protection Specifications (March 2021). Roots discovered during excavation are to be cleanly severed by hand.
6	Black walnut (<i>Juglans</i> nigra)	30.2, 28	Subject property	Fair: seam and bulge at main union (@0.6m)	Retain	Retain and protect as per the City of Ottawa Tree Protection Specifications (March 2021). Roots discovered during excavation are to be cleanly severed by hand.


¹ Please refer to the attached Tree Information map for tree numbers. Note that this includes a tree layer added to the site plan (in pdf format) provided by the client. This layer includes only information about the trees and the original plan is not altered in this process.

²Ownership of the tree in this report is based on the information provided and should not be used as a determination of ownership. For ownership disputes, a survey should be relied on. For boundary trees, consent from the adjacent property owner is required for removal as part of the application.



APPENDIX B

PHOTOGRAPHS



Right upper: Trees 3 and 4 - private oaks to be retained.

Right lower: Tree 1 (left) – private oak to be removed, and Tree 2 (right) – boundary oak to be retained.





APPENDIX C

ASSUMPTIONS AND LIMITING CONDITIONS

Intended Use of the Report

This Report was prepared by Dendron Forestry Services (hereafter "Dendron") at the request of the Client. The results, observations, interpretations, analysis, recommendations, and conclusions contained within this Report are to be used solely for the purposes outlined within this Report. All other uses are impermissible and unintended, unless specifically stated in writing in the Report.

Intended User of the Report

This Report was prepared by Dendron for the exclusive use of the Client and may not be used or relied upon by any other party. All other users are unintended and unauthorized, unless specifically stated in writing in the Report.

Limitations of this Report

This Report is based on the circumstances and on-site conditions as they existed at the time of the site inspection and the information provided by the Client and/or third parties to Dendron. On-site conditions may limit the extent of the on-site inspection(s) conducted by Dendron, including weather events such as rain, flooding, storms, winds, tornados, snowfall, snow cover, hail; obstructions including fencing, dwellings, buildings, sheds, plants, and animals; lack of access to the entire perimeter of the tree due to adjacent properties; the shape of the tree; and accessibility of the tree crown, branches, trunk, or roots for examination.

In the event that information provided by the Client or any third parties, including but not limited to documents, records, site and grading plans, permits, or representations or any site conditions are updated or change following the completion of this Report, this Report is no longer current and valid and cannot be relied upon for the purpose for which it was prepared. Dendron and its agents, assessors, and/or employees are not liable for any damages, injuries, or losses arising from amendments, revisions, or changes to the documents, records, site and grading plans, permits, representations, or other information upon which Dendron relied in preparing this Report.

No assessment of any other trees or plants has been undertaken by Dendron. Dendron and its agents, assessors, and/or employees are not liable for any other trees or plants on or around the subject Property except those expressly identified herein. The results, observations, interpretations, analysis, recommendations, and conclusions contained within this Report apply only to the trees identified herein.

Trees and plants are living organisms and subject to change, damage, and disease, and the results, observations, interpretations, analysis, recommendations, and conclusions as set out in this Report are valid only as at the date any inspections, observations, tests, and analysis took place. No guarantee, warranty, representation, or opinion is offered or made by Dendron as to the length of the validity of the results, observations, interpretations, analysis, recommendations, and conclusions contained within this Report. As a result the Client shall only rely upon this Report as representing the results, observations, interpretations, analysis, recommendations, and conclusions that were made as at the date of such inspections, observations, tests, and analysis. The trees discussed in this Report should be re-assessed periodically and at least within one year of the date of this Report.

No Opinion regarding ownership of the Tree

This Report was not prepared to make a determination as to ownership of the subject tree(s). Where ownership of the subject tree(s) is identified within this Report, said identification is based on the information provided by the Client and third parties, including surveys, permits, and site and grading plans and may not be relied upon as a guarantee, warranty, or representation of ownership.

Assumptions

This Report is based on the circumstances and conditions as they existed at the time of the site inspection and the information provided by the Client and/or third parties to Dendron. Where documents, records, site and grading plans, permits, representations, and any other information was provided to Dendron for the purpose of preparing this Report, Dendron assumed that said information was correct and up-to-date and prepared this Report in reliance on that information. Dendron and its agents, assessors, and/or employees, are not responsible for the veracity or accuracy of such information. Dendron and its agents, assessors, or employees are not liable for any damages, injuries, or losses arising from inaccuracies, errors, and/or omissions in the documents, records, site and grading plans, permits, representations, or other information upon which Dendron relied in preparing this Report.

For the purpose of preparing this Report, Dendron and its agents, assessors, and/or employees assumed that the property which is the subject of this Report is in full compliance with all applicable federal, provincial, municipal, and local statutes, regulations, by-laws, guidelines, and other related laws. Dendron and its agents, assessors, and/or employees are not liable for any issues with respect to non-compliance with any of the above-referenced statutes, regulations, bylaws, guidelines, and laws as it may pertain to or affect the property to which this Report applies.

For the purpose of preparing this Report, Dendron and its agents, assessors, and/or employee assumed that there are no hidden or unapparent conditions affecting the results, observations, interpretations, analysis, recommendations, and conclusions contained within this Report.



Dendron Forestry Services

No Publication

The Client acknowledges and agrees that all intellectual property rights and title, including without limitation, all copyright in this Report shall remain solely with Dendron Forestry. Possession of this Report, or a copy thereof, does not entitle the Client or any third party to the right of publication or reproduction of the Report for any purpose save and except where Dendron has given its prior written consent.

Neither all nor any part of the contents of this Report shall be disseminated to the public through advertising, public relations, news, sales, the internet or other media (including, without limitation, television, radio, print or electronic media) without the prior written consent of Dendron Forestry.

Implementing the Report Recommendations

Dendron and its agents, assessors, and/or employees accept no responsibility for the implementation of any part of this Report unless specifically requested to provide oversight on the implementation of the recommendations. In the event that inspection or supervision of all or part of the implementation of the within recommendations is requested, that request shall be in writing and the details agreed to in writing by both parties.

Dendron and its agents, assessors, and/or employees are not liable for any damages or injuries arising from the manner in which the recommendations in this Report are implemented, including failure to, incorrect, or negligent implementation of the recommendations.

Further Services

Neither Dendron nor any assessor employed or retained by Dendron for the purpose of preparing or assisting in the preparation of this Report shall be required to provide any further consultation or services to the Client, save and except as already carried out in the preparation of this Report and including, without limitation, to act as an expert witness or witness in any court in any jurisdiction unless the Client has first made specific arrangements with respect to such further services, including, without limitation, providing the payment of the Report's regular hourly billing fees.

Limits of Liability

In carrying out this Report, Dendron and its agents, assessors, and/or employees have exercised a reasonable standard of care, skill, and diligence as would be customarily and normally provided in carrying out this Report. While reasonable efforts have been made to ensure that the trees recommended for retention are healthy, no guarantees are offered, or implied, that these trees, or all parts of them will remain standing. It is professionally impossible to predict with absolute certainty the behaviour of any single tree or group of trees, or all their component parts, in all given circumstances. Inevitably, a standing tree will always pose some risk. Most trees have the potential to fall, lean, or otherwise pose a danger to property and persons in the event of adverse weather conditions, and this risk can only be eliminated if the tree is removed.

Without limiting the foregoing, no liability is assumed by Dendron for:

- a) any legal description provided with respect to the Property;
- b) issues of title and or ownership respect to the Property;
- c) the accuracy of the Property line locations or boundaries with respect to the Property; and
- d) the accuracy of any other information provided to Dendron by the Client or third parties;
- e) any consequential loss, injury or damages suffered by the Client or any third parties, including but not limited to replacement costs, loss of use, earnings and business interruption; and
- f) the unauthorized distribution of the Report.

The total monetary amount of all claims or causes of action the Client may have as against Dendron Forestry, including but not limited to claims for negligence, negligent misrepresentation, and breach of contract, shall be strictly limited solely to the total amount of fees paid by the Client to Dendron Forestry pursuant to the Contract for Services dated November 5, 2024, for which this Assessment was carried out.

Further, under no circumstance may any claims be initiated or commenced by the Client against Dendron or any of its directors, officers, employees, contractors, agents, assessors, or Assessors, in contract or in tort, more than 12 months after the date of this Report.

No Third Party Liability

This Report was prepared by Dendron exclusively for the Client for the purpose set out in the Report. Any use which a third party makes of this Report, or any reliance on or decisions a third party may make based upon this Report, are made at the sole risk of any such third parties. Dendron Forestry accepts no responsibility for any damages or loss suffered by any third party or by the Client as a result of decisions made or actions based upon the unauthorized use or reliance of this Report by any such party.

General

Any plans and/or illustrations in this Report are included only to help the Client visualize the issues in this Report and shall not be relied upon for any other purpose. This report is best viewed in colour. Any copies printed in black and white may make some details difficult to properly understand. Dendron accepts no liability for misunderstandings due to a black and white copy of the report.

Notwithstanding any of the above, nothing in this Report is taken to absolve the Client of the responsibility of obtaining a new Report in the event that the circumstances of the tree change.

Tree ¹	Species	DBH (cm)	Tree condition	Forester recommendation
1	Red oak (Quercus rubra)	57	Good	Remove: in excavation footprint. Tree permit required for removal.
2	Red oak (Quercus rubra)	51	Good	Retain and protect as per the City of Ottawa Tree Protection Specifications (March 2021). Roots discovered during excavation are to be cleanly severed by hand.
3	Red oak (Quercus rubra)	38,42	Good	Retain and protect as per the City of Ottawa Tree Protection Specifications (March 2021). Roots discovered during excavation are to be cleanly severed by hand.
4	Red oak (Quercus rubra)	52	Good	Retain and protect as per the City of Ottawa Tree Protection Specifications (March 2021). Roots discovered during excavation are to be cleanly severed by hand.
5	Red oak (Quercus rubra)	50 (estimate)	Good: some included bark at main union	Retain and protect as per the City of Ottawa Tree Protection Specifications (March 2021). Roots discovered during excavation are to be cleanly severed by hand.
6	Black walnut (Juglans nigra)	30.2, 28	Fair: seam and bulge at main union (@0.6m)	Retain and protect as per the City of Ottawa Tree Protection Specifications (March 2021). Roots discovered during excavation are to be cleanly severed by hand.

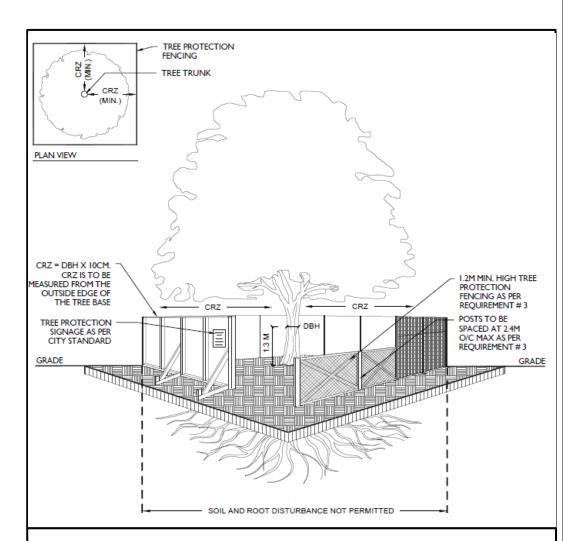




Note: the tree layer has been added to the original base layer supplied by the client in pdf format. This layer refers to the trees only, and the original base has not been altered in the process, although it may be cropped. Refer to the original plan for details as quality is lost when importing the plan into the software used to create the tree layer.

Base Layer: Site plan by Miroca Design Inc., dated November 2024

TIR Map – 320 River Road						
Date	Version	Prepared By				
19/11/2024	1	KM				



Failure to install and maintain fencing as described in this report may result in fines from the city.

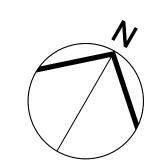
- PRIOR TO ANY WORK ACTIVITY WITHIN THE CRITICAL ROOT ZONE (CRZ = 10 X DIAMETER) OF A TREE, TREE PROTECTION FENCING MUST BE INSTALLED SURROUNDING THE CRITICAL ROOT ZONE, AND REMAIN IN PLACE UNTIL THE WORK IS COMPLETE.
- UNLESS PLANS ARE APPROVED BY CITY FORESTRY STAFF, FOR WORK WITHIN THE CRZ:
- DO NOT PLACE ANY MATERIAL OR EQUIPMENT INCLUDING OUTHOUSES;
- DO NOT ATTACH ANY SIGNS, NOTICES OR POSTERS TO ANY TREE;
- DO NOT RAISE OR LOWER THE EXISTING GRADE;
- TUNNEL OR BORE WHEN DIGGING;
- ENSURE THAT EXHAUST FUMES FROM ALL EQUIPMENT ARE NOT

- DO NOT DAMAGE THE ROOT SYSTEM, TRUNK, OR BRANCHES OR ANY

- DIRECTED TOWARD ANY TREE CANOPY.
- DO NOT EXTEND HARD SURFACE OR SIGNIFICANTLY CHANGE
- LANDSCAPING 3. TREE PROTECTION FENCING MUST BE AT LEAST 1.2M IN HEIGHT, AND CONSTRUCTED OF RIGID OR FRAMED MATERIALS (E.G. MODULOC - STEEL,
- PLYWOOD HOARDING, OR SNOW FENCE ON A 2"X4" WOOD FRAME) WITH POSTS 2.4M APART, SUCH THAT THE FENCE LOCATION CANNOT BE ALTERED. ALL SUPPORTS AND BRACING MUST BE PLACED OUTSIDE OF THE CRZ, AND INSTALLATION MUST MINIMISE DAMAGE TO EXISTING ROOTS.
- THE PLACEMENT OF PLYWOOD, WOOD CHIPS, OR STEEL PLATING OVER THE ROOTS FOR PROTECTION OR THE PROPER PRUNING AND CARE OF ROOTS WHERE ENCOUNTERED.

THE CITY'S TREE PROTECTION BY-LAW, 2020-340 PROTECTS BOTH CITY-OWNED TREES, CITY-WIDE, AND PRIVATELY-OWNED TREES WITHIN THE URBAN AREA. PLEASE REFER TO WWW.OTTAWA.CA/TREEBYLAW FOR MORE INFORMATION ON HOW THE TREE BY-LAW APPLIES.

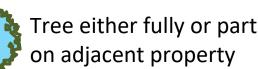




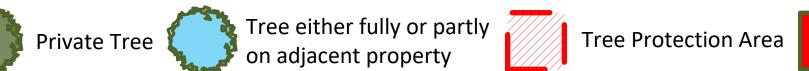









Legend





Replacement Tree Specifications

Note: Proposed tree locations are suggestions only and should be finalized only once construction is complete and should adhere to City of Ottawa Tree Planting Guidelines.

Trees 1-3 should be large trees at maturity. Site conditions are expected to be full light exposure and moderate moisture availability. The species that are present and currently growing very well are highly recommended. These include:

White pine – *Pinus strobus**Red oak – *Quercus rubra**White spruce – *Picea glauca**

Other suggested species include:

White oak - *Quercus alba**Silver maple - *Acer saccharinum**

Norway spruce - *Picea abies* Northern catalpa - *Catalpa speciosa* London plane tree *- Platanus x acerifolia*

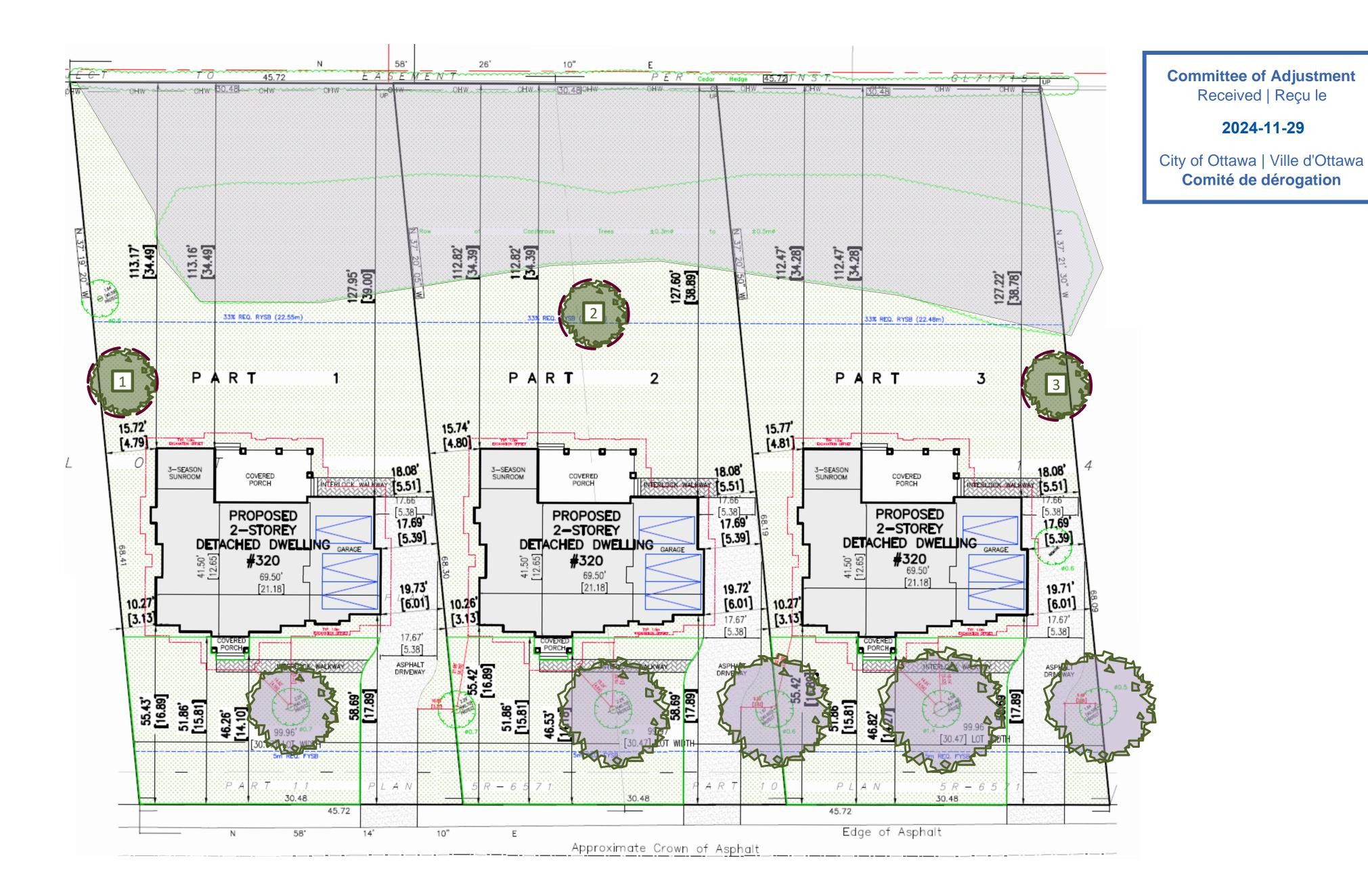
Sycamore - Platanus occidentalis

*Native to Ottawa region: Planting species native to a region can help maintain and enhance biodiversity.

Note: Norway maple (*Acer platanoides*) is *not* recommended as it is highly invasive and not a suitable tree for urban planting.


The species recommended herein are the most suitable species based on the existing plans. For best success, tree species should be matched to site conditions.

All deciduous trees must be a minimum of 50 mm in diameter measured no less than 15 cm above ground level. Coniferous trees must be no less than 200 cm in height.



Note: the tree layer has been added to the original site plan supplied by the client in pdf format. This layer refers to the trees only, and the original site plan has not been altered in the process. Refer to the original plan for details as quality is lost when importing the plan into the mapping software used to

create the tree layer.



Tree Planting Plan – 320 River Road
Prepared by Dendron Forestry Services
Version 1.0, November 20, 2024
For more information, please contact:
info@dendronforestry.ca

REMOVE DAMAGED OR
OBJECTIONABLE BRANCHES
FOLLOW MINOPER
ARBORICULTURAL PRACTICES DO
NOT REMOVE LEADER

T.RAIL STEEL STAKE 40X40X Smm MIN. AND
2400mm LONG. SECURE WITH GALVANIZED
WISE BRANCHES. THE CALVANIZED WISE
HOSE, ALLOWING SLACK IN GALVANIZED WISE
REMOVE STAKES AFTE ONE YEAR STAKE
REMOVE STAKES AFTE ONE YEAR STAKE
BRYOND EDGE OF ROOTBALL

75mm MULCH TO COVER ALL EXPOSED
SOL SURFACES. ENSURE MULCH IS PULLED
BACK MIN 75mm FROM BASE OF TREE

CONSTRUCT 160 mm TOPSOL SAUCER
AROUND THEE BASE.

TOPSOL AS PRE SPECIPICATIONS.

EIMMANTA AR POCKETS AND
SETTLEMENT OF TOPSOL.

SCARIPY SIDES OF PLANTING PIT SOmm

CLIT AND REMOVE BURLAP AND WIRE
BASKETS FROM TOP 10 OF ROOT BALL
WITHOUT DISTURBING ROOTS

KEY SPACING GUIDELINES

For Deciduous Trees:

- Minimum 50mm caliper stock
- 1.5m from sidewalks, driveways, walkways, fences, sound walls, and old stumps.

 PROTECT TRUNK DURING TRANSPORT AND INSTALLATION, ALL WRAPPING TO BE REMOVED BEFORE FINAL INSPECTION;
 ALL PROTECTIVE WRAPPING SHALL BE REMOVED AFTER INSTALLATION;

STAKING OF TREES SHALL BE PERFORMED ONLY IF DEEMED NECESSARY
 ALL DIMENSION IN MILLIMETERS UNLESS OTHERWISE NOTED.

- 2.5m from curbs, hydro transformers, or behind fire hydrants
- 4-7m from any part of an existing tree, depending on canopy width
- 10m from bus shelters and community mailboxes

For Coniferous Trees:

- Follow same setbacks as deciduous, but due to the widest branching being at the base of the tree, conifers need greater setbacks for ground-level obstacles.
- Minimum 200cm height stock
- 4.5m setbacks from sidewalks, walkways, driveways, and curbs.
- Do not plant on corners where sight lines will be compromised.

TREES MUST BE WATERED REGULARLY FOLLOWING PLANTING TO ENSURE PROPER ESTABLISHMENT.

On average, a young tree needs 6 gallons (24 liters) of water twice per week. (Do not water using a sprinkler as water on the foliage can lead to fungal infection)

Placing a ring of mulch around the planting hole will help reduce water loss.

Ensure no mulch is touching the base of the tree.

Legend



New Private Tree



Existing Tree to be retained