

PLAN OF SURVEY OF

BLOCK 62 REGISTERED PLAN 4M-1748 CITY OF OTTAWA

SCALE 1 : 250 5 0 5 10 15 metres

J.D. BARNES LIMITED

© COPYRIGHT 2024

METRIC DISTANCES AND/OR COORDINATES SHOWN ON THIS PLAN ARE IN METRES AND CAN BE CONVERTED TO FEET BY DIVIDING BY 0.3048.

NOTES

BEARINGS ARE MTM GRID AND ARE REFERRED TO THE SOUTHERLY LIMIT OF rang ALOPEX ROW, HAVING A BEARING OF N 40*54'30" W, AS SHOWN ON THE REGISTERED PLAN 4M-1748.

DISTANCES SHOWN ARE GROUND.

ALL FOUND MONUMENTS ARE PB'S UNLESS OTHERWISE NOTED.

ALL FOUND MONUMENTS ARE JDB UNLESS OTHERWISE NOTED.

ALL BEARING AND DISTANCE MEASUREMENTS CONFORM TO REGISTERED PLAN 4M-1748 UNLESS NOTED OTHERWISE.

LEGEND

DENOTES SURVEY MONUMENT FOUND

PB DENOTES PLASTIC BAR
PIN DENOTES PROPERTY IDENTIFICATION NUMBER

DB DENOTES J.D. BARNES LIMITED

N=NORTH S=SOUTH E=EAST W=WEST

SURVEYOR'S CERTIFICATE

I CERTIFY THAT:

- 1. THIS SURVEY AND PLAN ARE CORRECT AND IN ACCORDANCE WITH THE SURVEYS ACT, THE SURVEYORS ACT AND THE REGULATIONS MADE UNDER THEM.
- 2. THE SURVEY WAS COMPLETED ON APRIL 1, 2024

____JUNE_17,_2024____ DATE C.M. FOX
ONTARIO LAND SURVEYOR

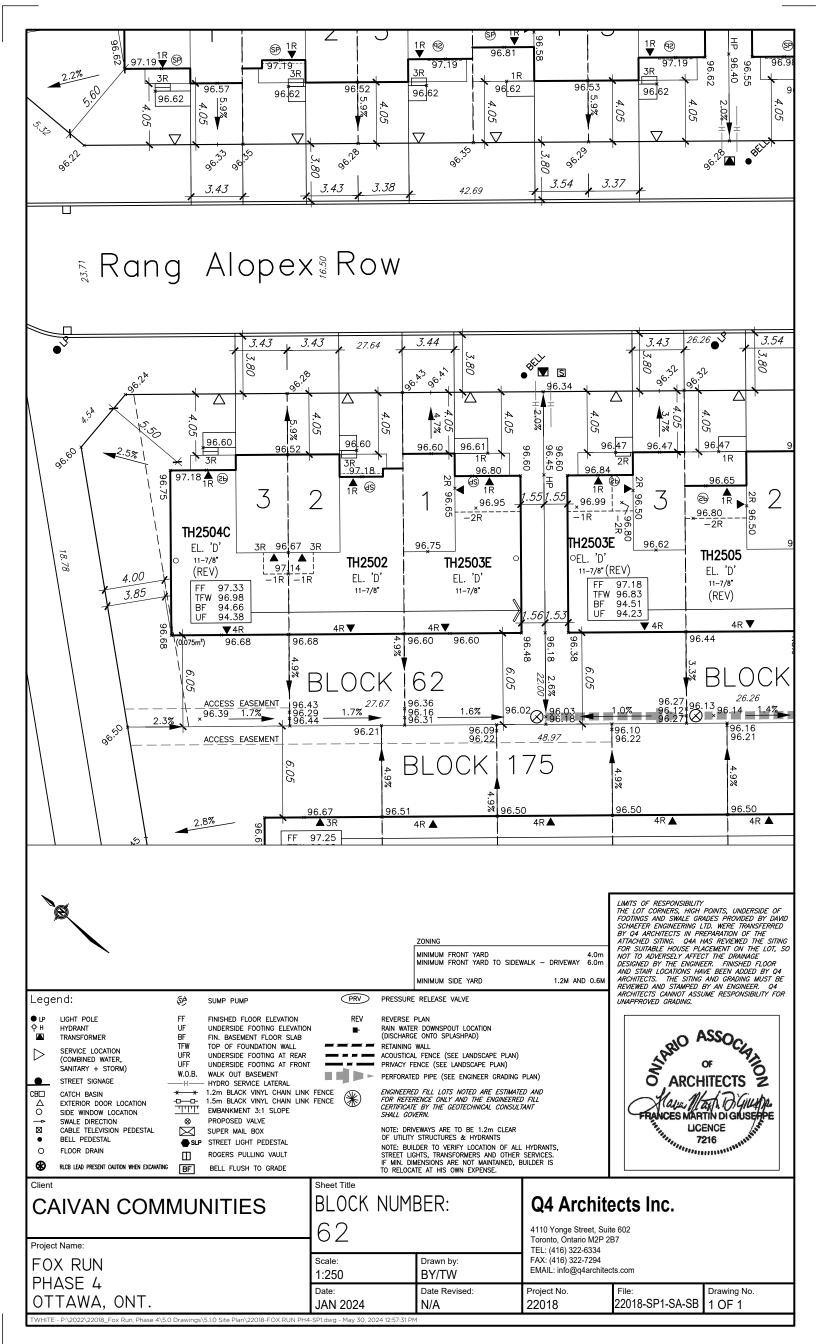
THIS PLAN OF SURVEY RELATES TO AOLS PLAN SUBMISSION FORM NUMBER V-76524



SURVEYING MAPPING GIS

6/17/2024 22-10-046-00 Ref.

22-10-046-00 (BLOCK 62)



Q4 ARCHITECTS INC.

4110 Yonge Street Suite 602, Toronto ON M2P 3B7

T. 416.322.6334 F. 416.322.7294 E. info@q4architects.com



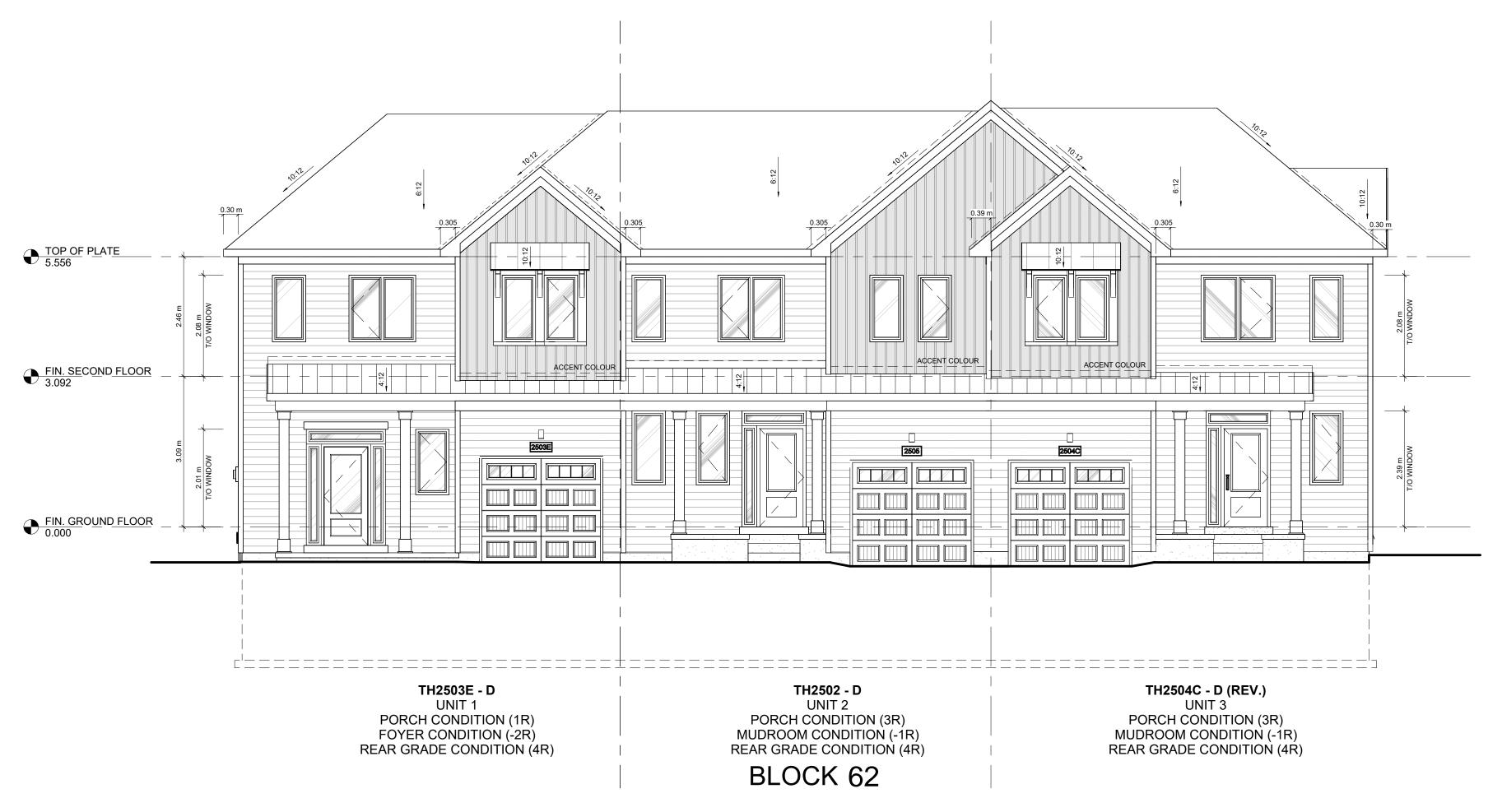
Drawings are NOT to be scaled. All drawings and specifications are instruments of service and the copyright property of the designer and must be returned upon request.

on the job and report any

Q4 Architects Inc. retains the copyright in all drawings, plans, sketches, and all digital information. They may not be copied or used for any other projects or purposes or distributed without the written consent of Q4 Architects Inc.

WALL TYPE LEGEND

BESSESSES 2 HR. RATED FIREWALL



BLOCK 62 - FRONT ELEVATION



TH2503E - D

UNIT 1

PORCH CONDITION (1R)

FOYER CONDITION (-2R)

REAR GRADE CONDITION (4R) BLOCK 62

BLOCK 62 - LEFT ELEVATION 1:64

2 ISSUED FOR PERMIT 01/08/2024 RR
1 ISSUED FOR SALES BLOCK APPROVAL 12/12/2022 KB Issued / Revision Chart

FOX RUN PH. 4 **BLOCK 62**

2024

D - FARMHOUSE

OTTAWA, ONTARIO 25' TOWNS

CAIVAN COMMUNITIES

Project No.	22018
Scale	3/16" = 1'-0"
Drawn By	RR
Checked By	JF

BLOCK 62 FRONT & LEFT **ELEVATIONS**

Q4 ARCHITECTS INC.

4110 Yonge Street Suite 602, Toronto ON M2P 3B7

T. 416.322.6334 F. 416.322.7294 E. info@q4architects.com

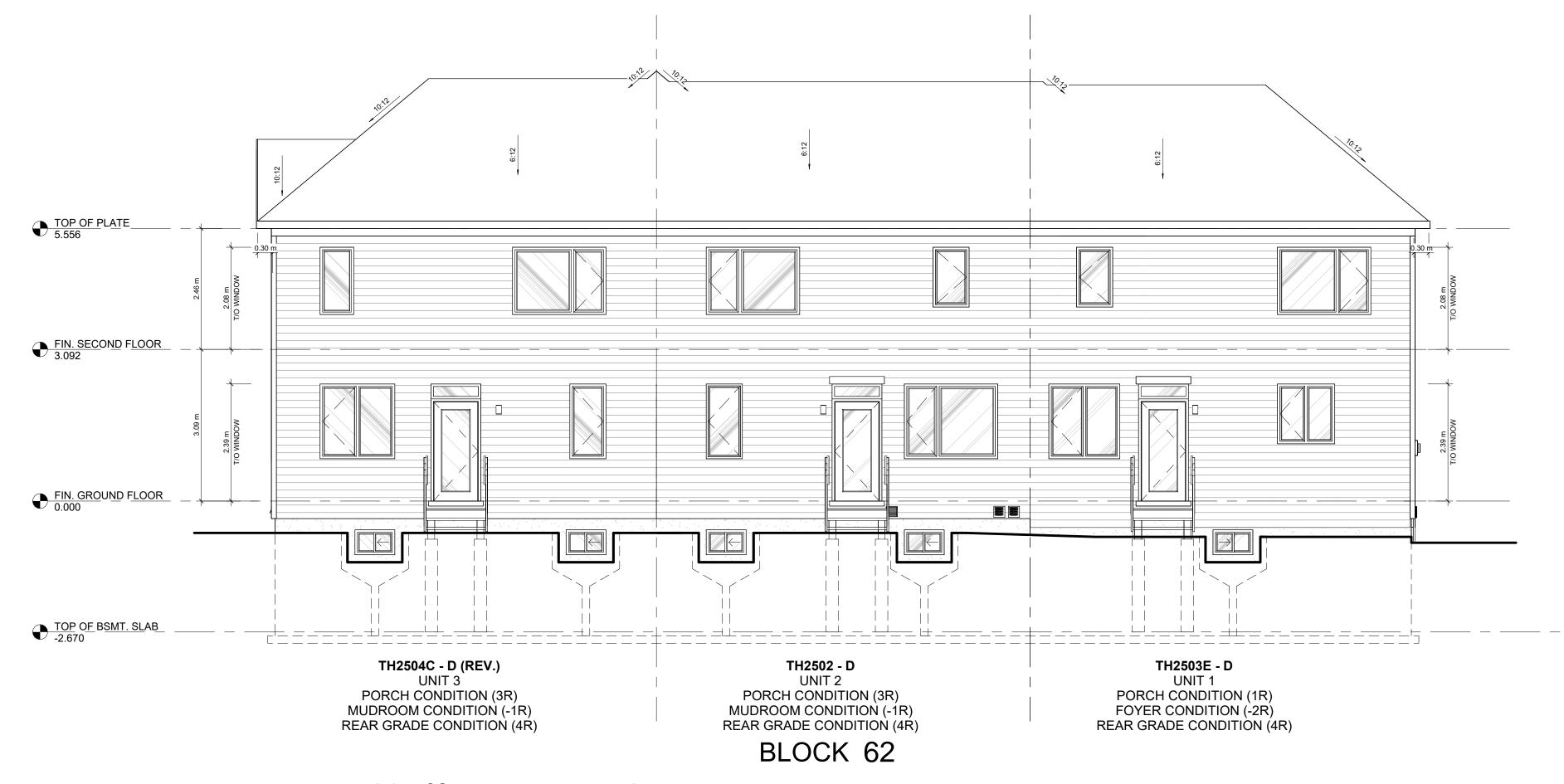


Drawings are NOT to be scaled. All drawings and specifications are instruments of service and the copyright property of the designer and must be returned upon request.

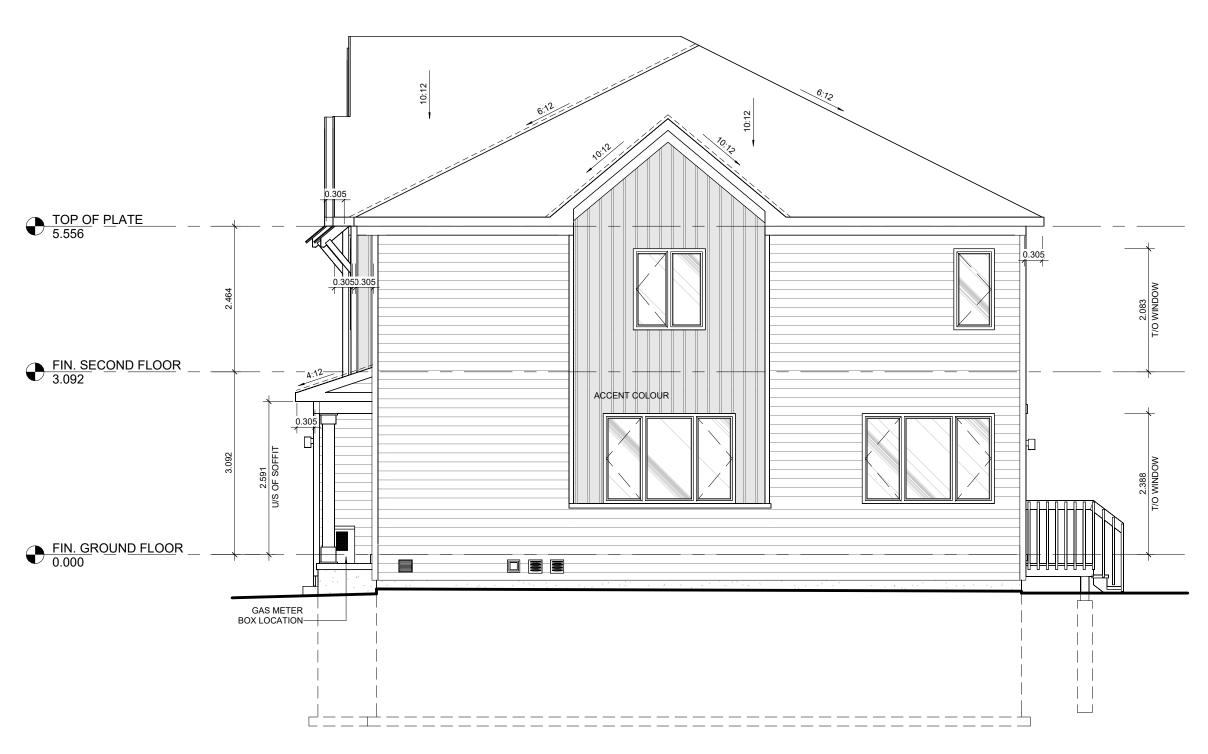
Q4 Architects Inc. retains the copyright in all drawings, plans, sketches, and all digital information. They may not be copied or used for any other projects or purposes or distributed without the written consent of Q4 Architects Inc.

WALL TYPE LEGEND

BREEF STREET STREET 2 HR. RATED FIREWALL



BLOCK 62 - REAR ELEVATION 1:64



TH2504C - D (REV.) UNIT 3 PORCH CONDITION (3R)
MUDROOM CONDITION (-1R)
REAR GRADE CONDITION (4R) BLOCK 62

BLOCK 62 - RIGHT ELEVATION 1:64

2 ISSUED FOR PERMIT 01/08/2024 RR
1 ISSUED FOR SALES BLOCK APPROVAL 12/12/2022 KB Issued / Revision Chart

FOX RUN PH. 4 **BLOCK 62**

2024

D - FARMHOUSE

OTTAWA, ONTARIO 25' TOWNS

CAIVAN COMMUNITIES

Project No.	22018
Scale	3/16" = 1'-0"
Drawn By	RR
Checked By	JF

BLOCK 62 REAR & RIGHT **ELEVATIONS**