

S C H E D U L E						
PART BLOCK PLAN PIN						
1						
2	ALL OF 242	4M-1687	PART OF 04487-3335			
3						

PARTS 1, 2 & 3 COMPRISE ALL OF PIN 04487-3335. PART 2 IS SUBJECT TO EASEMENT PER INST. OC2424260

# PLAN 4R-35406

Received and deposited April 13<sup>th</sup>, 2023

Alana Kinsey

Representative for the Land Registrar for the Land Titles Division of Ottawa-carleton (No.4)



## PLAN OF SURVEY OF

## BLOCK 242 **REGISTERED PLAN 4M-1687** CITY OF OTTAWA

Scale 1:500 

30 METRES

THE INTENDED PLOT SIZE OF THIS PLAN IS 914 mm IN WIDTH BY 610 mm IN HEIGHT WHEN PLOTTED AT A SCALE OF 1:500 m.

METRIC CONVERSION

DISTANCES AND COORDINATES SHOWN ON THIS PLAN ARE IN METRES AND CAN BE CONVERTED TO FEET BY DIVIDING BY 0.3048.

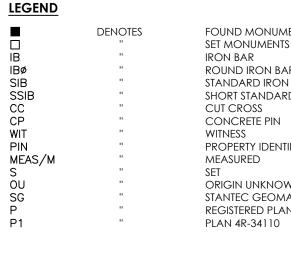
GRID SCALE CONVERSION

DISTANCES ARE GROUND AND CAN BE CONVERTED TO GRID BY MULTIPLYING BY THE COMBINED SCALE FACTOR OF 0.999935.

### **BEARING NOTE**

BEARINGS ARE GRID, DERIVED FROM CAN-NET VRS NETWORK GPS OBSERVATIONS ON NCC HORIZONTAL CONTROL MONUMENTS 19773035 AND 19680191, CENTRAL MERIDIAN, 76° 30' WEST LONGITUDE MTM ZONE 9, NAD83 (ORIGINAL).

19773035 N:5006060.42 E:324888.04 19680191 N:5033564.26 E:388064.94



FOUND MONUMENTS SET MONUMENTS ROUND IRON BAR STANDARD IRON BAR SHORT STANDARD IRON BAR CUT CROSS CONCRETE PIN WITNESS PROPERTY IDENTIFICATION NUMBER MEASURED

ORIGIN UNKNOWN STANTEC GEOMATICS LTD. REGISTERED PLAN 4M-1687

#### SURVEYOR'S CERTIFICATE

- I CERTIFY THAT : 1. THIS SURVEY AND PLAN ARE CORRECT AND IN ACCORDANCE WITH THE SURVEYS ACT, THE SURVEYORS ACT AND THE LAND TITLES ACT AND THE REGULATIONS MADE UNDER THEM.
- 2. THE SURVEY WAS COMPLETED ON THE 11th DAY OF APRIL, 2023.



THIS PLAN OF SURVEY RELATES TO AOLS PLAN SUBMISSION FORM NUMBER V-39325.



U .> \_\_\_  $\bigcirc$ alladium Sistered Plan 4m-10  $\cap$ de  $\nabla$  $\subseteq$ U prom

1681

SITE INFORMATION				
PROJECT DESCRIPTION	1 - MULTIFAMILY RESIDENTIAL APARTMENT (6 STOREY)			
TOTAL UNITS	177 UNITS			
CIVIC ADDRESS	425 CULDAFF RD.			
MUNICIPALITY	CITY OF OTTAWA			
ZONING	GM			
LEGAL DESCRIPTION	-			
LOT AREA	9,728.16 m <sup>2</sup>	2.40 ACRES	0.973 HECTARES	
BUILDING AREA	16,335.42	m <sup>2</sup>		
DENSITY	74.2 DU/ACRE			
FLOOR SPACE INDEX (FSI)	1.68			
LOT AREA BUILDING AREA DENSITY	9,728.16 m <sup>2</sup> 16,335.42 74.2 DU/ACRE		0.973 HECTARI	

ZONING SUMMARY					
	REQL	JIRED	PROP	OSED	
MAX. BUILDING HEIGHT	18 ı	m	18	m	
MIN. FRONT YARD S.B.	3.0	m	7.0	m	
MIN. REAR YARD S.B.	7.5	m	7.5	m	
MIN. INTERIOR SIDE YARD S.B.	3.0	m	3.0	m	
MIN. CORNER SIDE YARD S.B.	3.0	m	3.0	m	
MIN. LOT AREA	No minimum	m²	-	m <sup>2</sup>	
MIN. LOT WIDTH	No minimum	m	-	m	

VEHICULAR PARKING					
	REQUIRED	UNITS/AREA	REQUIRED	PROPOSED	
APARTMENT - REGULAR	1.2 / UNIT	177	212	177	
VISITORS	0.2 / UNIT	177	35	35	
TOTAL PARKING STALLS	TOTAL PARKING STALLS 247 212 *				
OTHER PARKING PROVISIONS					
SMALL CAR	MAX 50%		MAX 107	75	
ACCESSIBLE TYPE A			3	3	

\* SUBJECT TO VARIANCE

BUILDING INFORMATION					
BUILDING STOREYS UNIT COUNT FOOTPRINT GROSS BUILDI					
Α	6	177	2722.57 m <sup>2</sup>	16,335.42 m <sup>2</sup>	

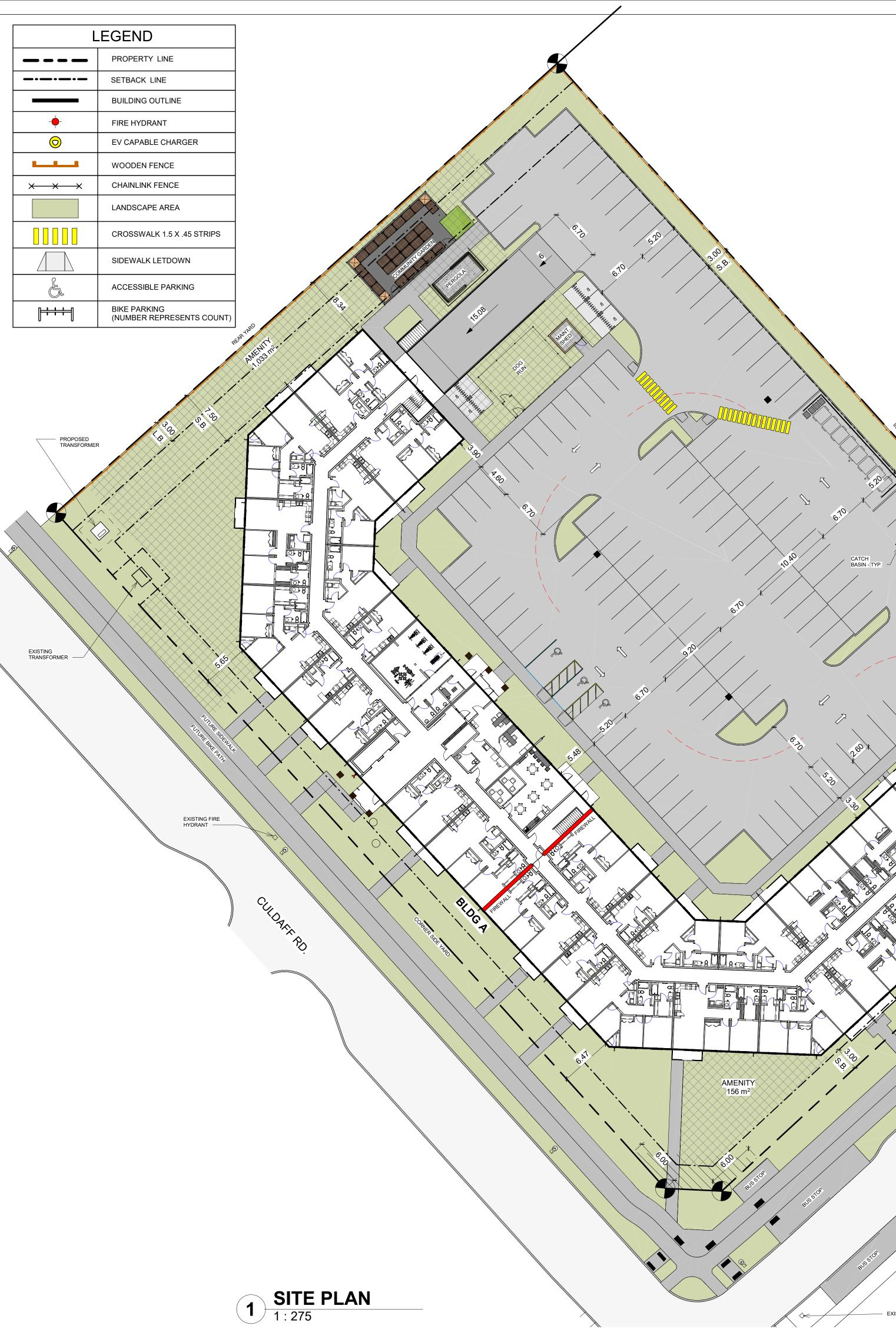
UNIT BREAKDOWN				
	BUILDING A			
TOTAL PER BUILDING	177			
		%		
STUDIO	24	13%		
1 BED / 1BATH	24	13%		
2 BED / 1 BATH	6	3%		
2 BED / 2 BATH	87	51%		
3 BED / 2 BATH	36	20%		
TOTAL	177 UNITS			

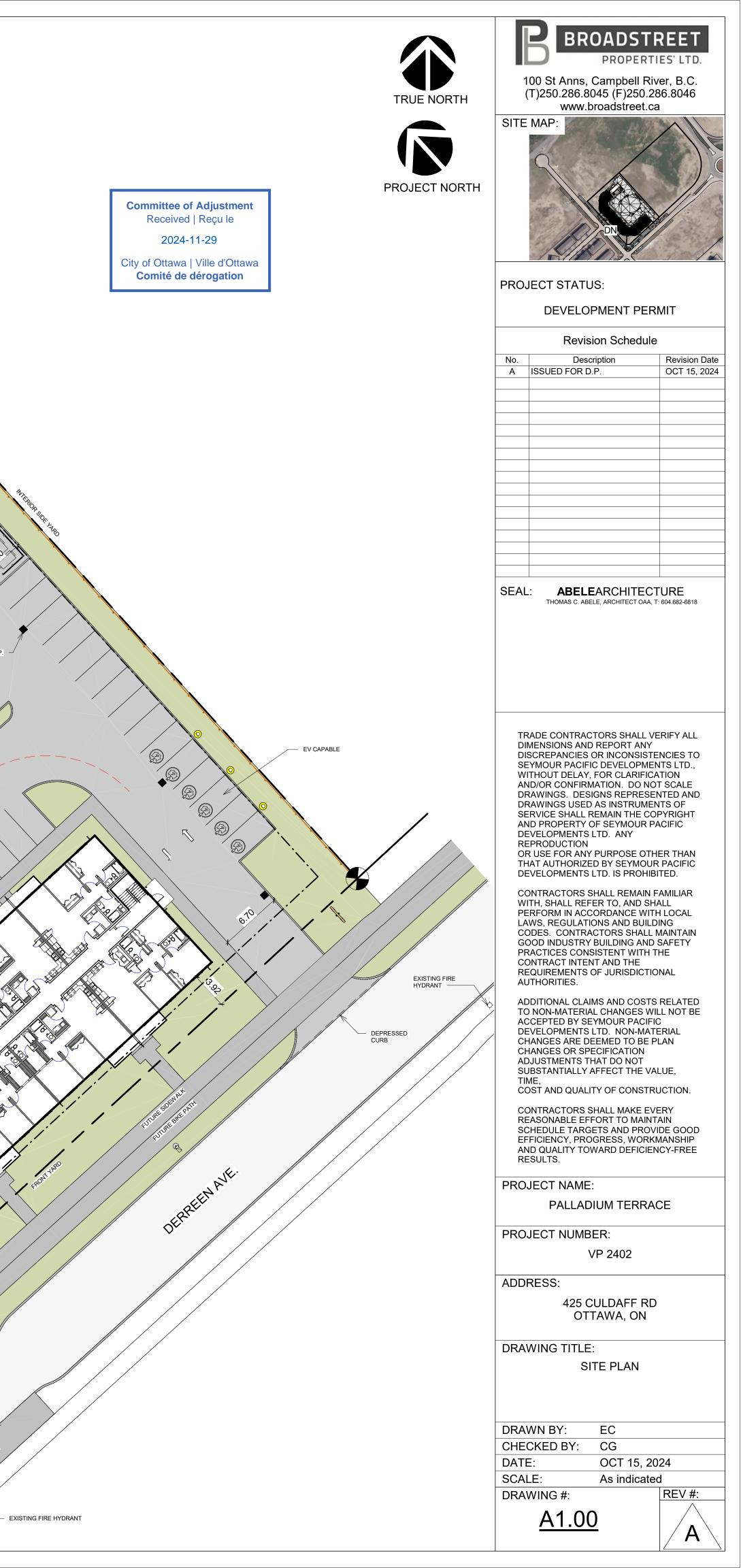
LANDSCAPE				
	REQUIRED	PROPOSED		
PERCENTAGE OF LOT AREA		35%		
m <sup>2</sup>		3387 m <sup>2</sup>		

BICYCLE PARKING				
	RATE	UNITS/AREA	REQUIRED	PROPOSED
APARTMENT BUILDING	0.5 / UNIT	177	89	108
TOTAL BICYCLE			89	108
<b>OTHER BICYCLE PROVISIONS</b>				
MAX BIKE STALLS IN LANDSCAPED AREA	50%	-	45	40
MIN HORIZONTAL BIKE STALL	50%	-	45	48
MIN SECURED BIKE STALLS	25%	-	22	68

AMENITY				
RATE REQUIRED				
TOTAL AMENITY SPACE	6m² / DU	<b>1062</b> m <sup>2</sup>	1331.35 m²	
COMMUNITY AMENITY AREA (50% MIN OF TOTAL)		531 m²	1331.35 m²	

L	EGEND
<b>— —</b>	PROPERTY LINE
	SETBACK LINE
	BUILDING OUTLINE
	FIRE HYDRANT
0	EV CAPABLE CHARGE
	WOODEN FENCE
× × ×	CHAINLINK FENCE
	LANDSCAPE AREA
	CROSSWALK 1.5 X .45
	SIDEWALK LETDOWN
G	ACCESSIBLE PARKING
<b>[++++</b> ]	BIKE PARKING (NUMBER REPRESENT








	www.broadstreet.c	а
ITE	MAP:	
	· · · · · · · · · · · · · · · · · · ·	
ROJ	JECT STATUS:	
	DEVELOPMENT PER	MIT
	Revision Schedule	<u> </u>
No.	Description	Revision Date
A	ISSUED FOR D.P.	OCT 15, 2024
	· · · · · · · · · ·	
CAL	.: <b>ABELEARCHITEC</b> THOMAS C. ABELE, ARCHITECT OAA,	
тр	ADE CONTRACTORS SHALL V	
DI	MENSIONS AND REPORT ANY SCREPANCIES OR INCONSISTI	
SE	YMOUR PACIFIC DEVELOPME	NTS LTD.,
AN	ID/OR CONFIRMATION. DO NO RAWINGS. DESIGNS REPRESE	T SCALE
DF	RAWINGS USED AS INSTRUME RVICE SHALL REMAIN THE CC	NTS OF
AN	ID PROPERTY OF SEYMOUR P EVELOPMENTS LTD. ANY	
OF	EPRODUCTION R USE FOR ANY PURPOSE OTH	
	IAT AUTHORIZED BY SEYMOUI EVELOPMENTS LTD. IS PROHIE	
	ONTRACTORS SHALL REMAIN	
PE	ITH, SHALL REFER TO, AND SH RFORM IN ACCORDANCE WIT	H LOCAL
CC	WS, REGULATIONS AND BUILD DDES. CONTRACTORS SHALL	MAINTAIN
PR	DOD INDUSTRY BUILDING AND RACTICES CONSISTENT WITH	
RE	ONTRACT INTENT AND THE EQUIREMENTS OF JURISDICTIO JTHORITIES.	DNAL
_	DITIONAL CLAIMS AND COSTS	
TC	) NON-MATERIAL CHANGES W CCEPTED BY SEYMOUR PACIFI	ILL NOT BE
DE	EVELOPMENTS LTD. NON-MAT	ERIAL
C⊦	HANGES OR SPECIFICATION	
TIN	JBSTANTIALLY AFFECT THE VA ME,	·
CC	OST AND QUALITY OF CONSTR	UCTION.
RE	ONTRACTORS SHALL MAKE EV EASONABLE EFFORT TO MAIN	ΓΑΙΝ
EF	CHEDULE TARGETS AND PROV FICIENCY, PROGRESS, WORK	MANSHIP
	ND QUALITY TOWARD DEFICIEI ESULTS.	NCY-FREE
RO	JECT NAME:	
	PALLADIUM TERRA	CE
	en e	
RO		
	VP 2402	
DD	RESS:	
	425 CULDAFF RD	)
	OTTAWA, ON	
RA\	WING TITLE:	
	ELEVATION - COLO	IIR
RA	WN BY: Author	
	CKED BY: CG	
)ATE	E: OCT 15, 20	)24

As indicated

REV #:

 $\langle \mathsf{A} \rangle$ 

PROPERTIES' LTD.



AM 13

> σ 4

> > õ

6

