

I REQUIRE THIS PLAN TO BE DEPOSITED UNDER THE LAND TITLES ACT. DATE: <u>Cleug. 14/19</u>			PLAN 4R- 32/56 RECEIVED AND DEPOSITED DATE: <u>AVGUST 14, 2019</u>	
Daniel Robinson ONTARIO LAND SURVEYOR			LARSENE REPRESENTATIVE FOR L FOR THE LAND TITLES OTTAWA-CARLET	AND REGISTRAR DIVISION OF
		S	CHEDULE	
PART	LOT	PLAN	PIN	AREA (Sq.m.)
1				233.8
2	16	35		12.0
3	(EAST		All of 04096-0166	70.7
4				34.8
5	AVENUE)			94.6
6				13.5

PLAN OF SURVEY OF

LOT 16 (EAST CARRUTHERS AVENUE) REGISTERED PLAN 35 CITY OF OTTAWA

FARLEY, SMITH & DENIS SURVEYING LTD. 2019 Scale 1.100

Scale .	1: 100			
0	2.5	5	7.5	10 metres
		L		

Metric Note

Distances and coordinates on this plan are in metres and can be converted to feet by dividing by 0.3048.

Distance Note

Distances shown on this plan are ground distances and can be converted to grid distances by multiplying by the combined scale factor of 0.99994.

Bearing Note Bearings are grid and are referred to the easterly limit of Carruthers Avenue having a bearing of N 22° 44' 10" W as shown on Plan 5R-7356 and are referred to the Central Meridian of MTM Zone 9 (76°30' West Longitude) Nad-83 (Original).

CO-ORDINATES WERE DERIVED FROM CAN-NET REAL TIME NETWORK OBSERVATIONS, MTM ZONE 9, N.A.D. 1983 (ORIGINAL).						
POINT ID	POINT ID NORTHING EASTING					
A	5029917.17	365133.31				
₿ [,]	5029987.68	365103.76				
01919680005	5027191.26	361496.76				
01919680105 5024915.16 373971.65						
CO-ORDINATES ARE MTM ZONE 9, N.A.D. 1983 (ORIGINAL), TO URBAN						
ACCURACY PER SEC. 14 (2) OF O.REG. 216/10, AND CANNOT, IN THEMSELVES,						
BE USED TO RE-ESTABLISH CORNERS OR BOUNDARIES SHOWN ON THIS PLAN.						

0	Denotes	Survey Monument Planted
		Survey Monument Found
—∎— CC		Cut Cross
CP	11	Concrete Pin
SSIB	n	Short Standard Iron Bar
SSIB*		Short Standard Iron Bar (0.3m long)
IB		Iron Bar
IB*		Iron Bar (0.3m long)
Meas		Measured
(P1)		Registered Plan 35
(P2)		Plan by (1692) dated December 15, 2017 (File No. 527-17
(P3)		Plan by (1319) dated January 4, 1991 (Ref. No. 24-35)
(P4)		Plan by (AOG) dated November 29, 1979 (Ref D-8)
(P5)	0	Plan by (647) dated May 31, 1982
(P6)	0	Plan 4R-24812
(P7)	"	Plan by (1692) dated July 10, 2018 (File No. 288-18)
OHW	- "	Overhead Wires
OUP		Utility Pole
BF	11	Board Fence
C/L	0	Centreline

Surveyor's Certificate

I certify that : 1. This survey and plan are correct and in accordance with the Surveys Act, the Surveyors Act and the Land Titles Act and the Regulations made under them. 2. The survey was completed on the 6th day of August, 2019.

Aug.14

Daniel Robinson Ontario Land Surveyor

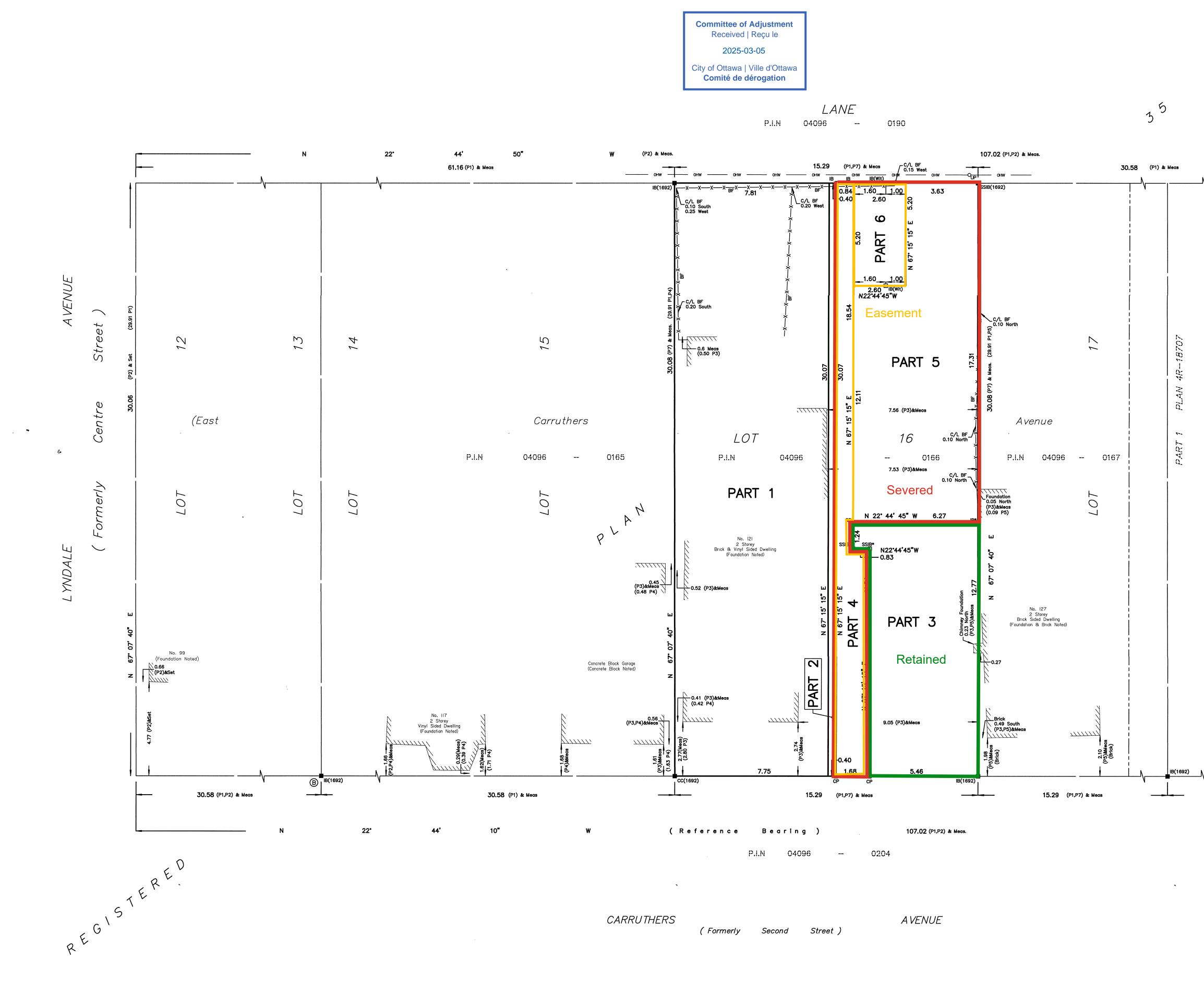
FARLEY, SMITH & DENIS SURVEYING LTD.

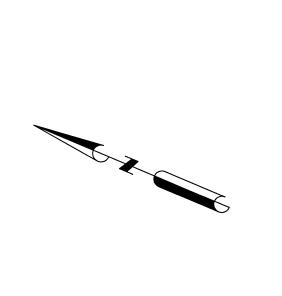
ONTARIO LAND SURVEYORS CANADA LAND SURVEYORS

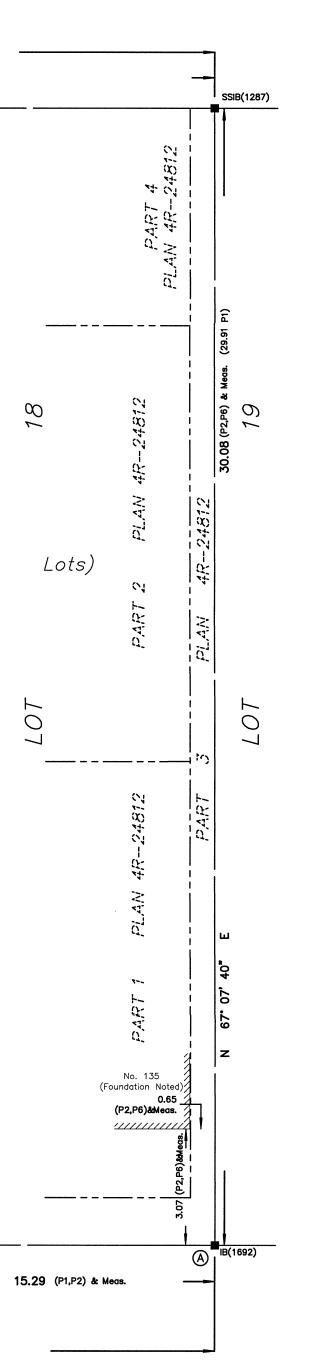
190 COLONNADE ROAD, OTTAWA, ONTARIO K2E 7J5 TEL. (613) 727-8226 FAX. (613) 727-1826

J:\2018\638-18_121 Carruthers Ave_Rplan\Final\638-18 121 Carruthers Ave_LT 16 RP35_R_F.dwg

INDEX No. : 3855 FILE No. : 638-18







I REQUIRE THIS PLAN TO BE DEPOSITED UNDER THE LAND TITLES ACT. DATE: <u>Cleug. 14/19</u>			PLAN 4R- 32/56 RECEIVED AND DEPOSITED DATE: <u>AVGUST 14, 2019</u>	
Daniel Robinson ONTARIO LAND SURVEYOR			LARSENE REPRESENTATIVE FOR L FOR THE LAND TITLES OTTAWA-CARLET	AND REGISTRAR DIVISION OF
		S	CHEDULE	
PART	LOT	PLAN	PIN	AREA (Sq.m.)
1				233.8
2	16	35		12.0
3	(EAST		All of 04096-0166	70.7
4				34.8
5	AVENUE)			94.6
6				13.5

PLAN OF SURVEY OF

LOT 16 (EAST CARRUTHERS AVENUE) REGISTERED PLAN 35 CITY OF OTTAWA

FARLEY, SMITH & DENIS SURVEYING LTD. 2019 Scale 1.100

Scale .	1: 100			
0	2.5	5	7.5	10 metres
		L		

Metric Note

Distances and coordinates on this plan are in metres and can be converted to feet by dividing by 0.3048.

Distance Note

Distances shown on this plan are ground distances and can be converted to grid distances by multiplying by the combined scale factor of 0.99994.

Bearing Note Bearings are grid and are referred to the easterly limit of Carruthers Avenue having a bearing of N 22° 44' 10" W as shown on Plan 5R-7356 and are referred to the Central Meridian of MTM Zone 9 (76°30' West Longitude) Nad-83 (Original).

CO-ORDINATES WERE DERIVED FROM CAN-NET REAL TIME NETWORK OBSERVATIONS, MTM ZONE 9, N.A.D. 1983 (ORIGINAL).						
POINT ID	POINT ID NORTHING EASTING					
A	5029917.17	365133.31				
₿ [,]	5029987.68	365103.76				
01919680005	5027191.26	361496.76				
01919680105 5024915.16 373971.65						
CO-ORDINATES ARE MTM ZONE 9, N.A.D. 1983 (ORIGINAL), TO URBAN						
ACCURACY PER SEC. 14 (2) OF O.REG. 216/10, AND CANNOT, IN THEMSELVES,						
BE USED TO RE-ESTABLISH CORNERS OR BOUNDARIES SHOWN ON THIS PLAN.						

0	Denotes	Survey Monument Planted
		Survey Monument Found
—∎— CC		Cut Cross
CP	11	Concrete Pin
SSIB	n	Short Standard Iron Bar
SSIB*		Short Standard Iron Bar (0.3m long)
IB		Iron Bar
IB*		Iron Bar (0.3m long)
Meas		Measured
(P1)		Registered Plan 35
(P2)		Plan by (1692) dated December 15, 2017 (File No. 527-17
(P3)		Plan by (1319) dated January 4, 1991 (Ref. No. 24-35)
(P4)		Plan by (AOG) dated November 29, 1979 (Ref D-8)
(P5)	0	Plan by (647) dated May 31, 1982
(P6)	0	Plan 4R-24812
(P7)	"	Plan by (1692) dated July 10, 2018 (File No. 288-18)
OHW	- "	Overhead Wires
OUP		Utility Pole
BF	11	Board Fence
C/L	0	Centreline

Surveyor's Certificate

I certify that : 1. This survey and plan are correct and in accordance with the Surveys Act, the Surveyors Act and the Land Titles Act and the Regulations made under them. 2. The survey was completed on the 6th day of August, 2019.

Aug.14

Daniel Robinson Ontario Land Surveyor

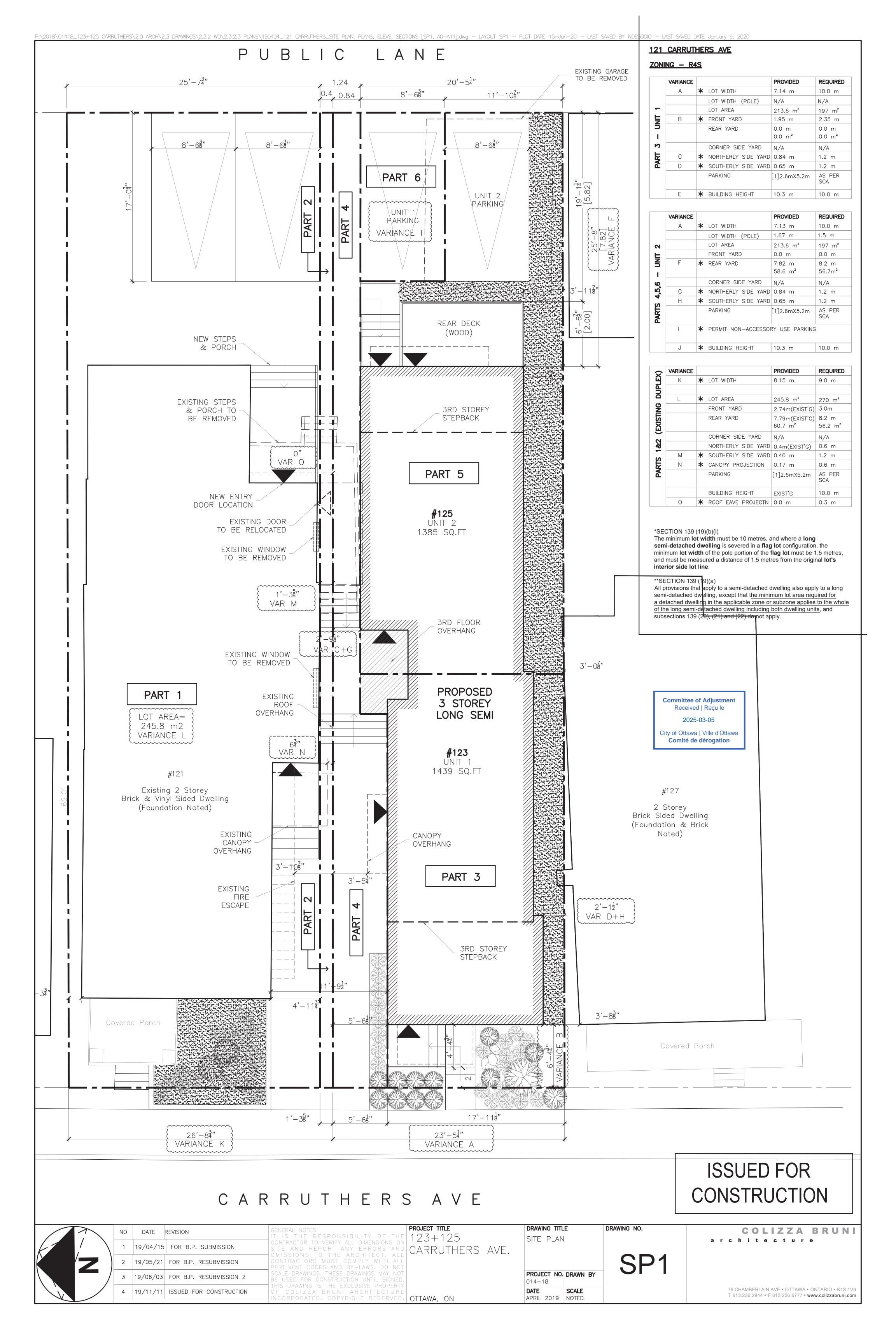
FARLEY, SMITH & DENIS SURVEYING LTD.

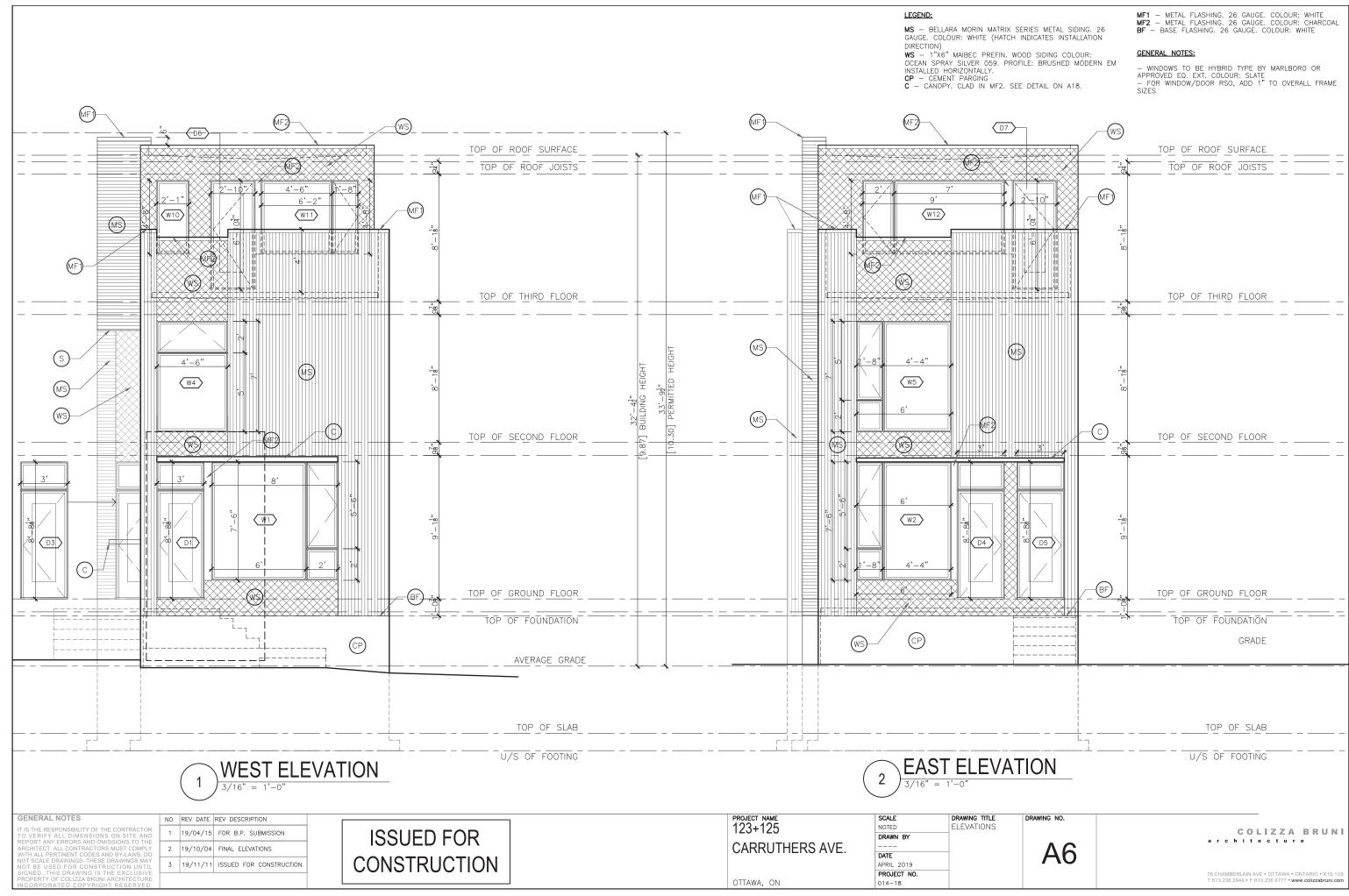
ONTARIO LAND SURVEYORS CANADA LAND SURVEYORS

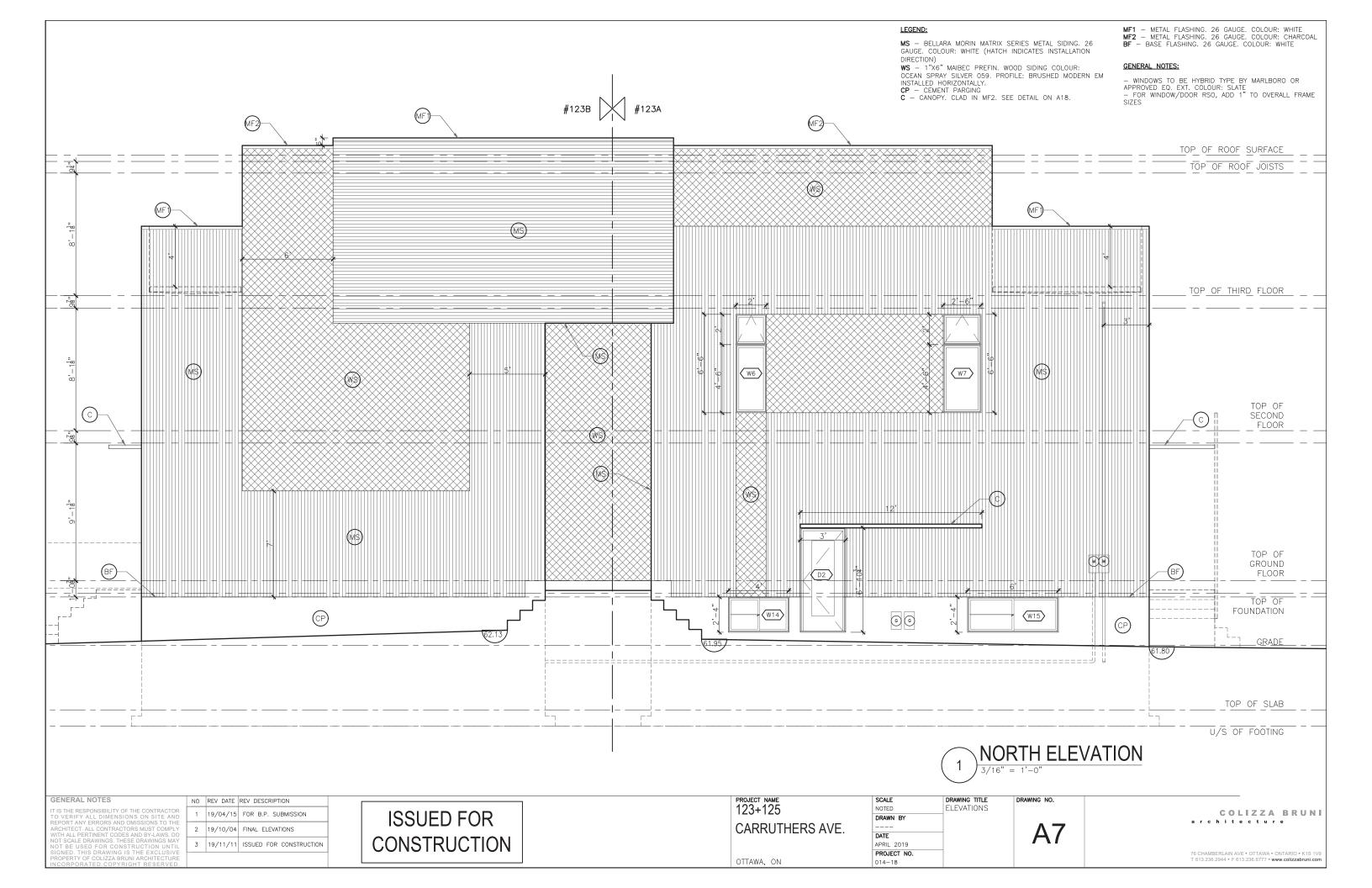
190 COLONNADE ROAD, OTTAWA, ONTARIO K2E 7J5 TEL. (613) 727-8226 FAX. (613) 727-1826

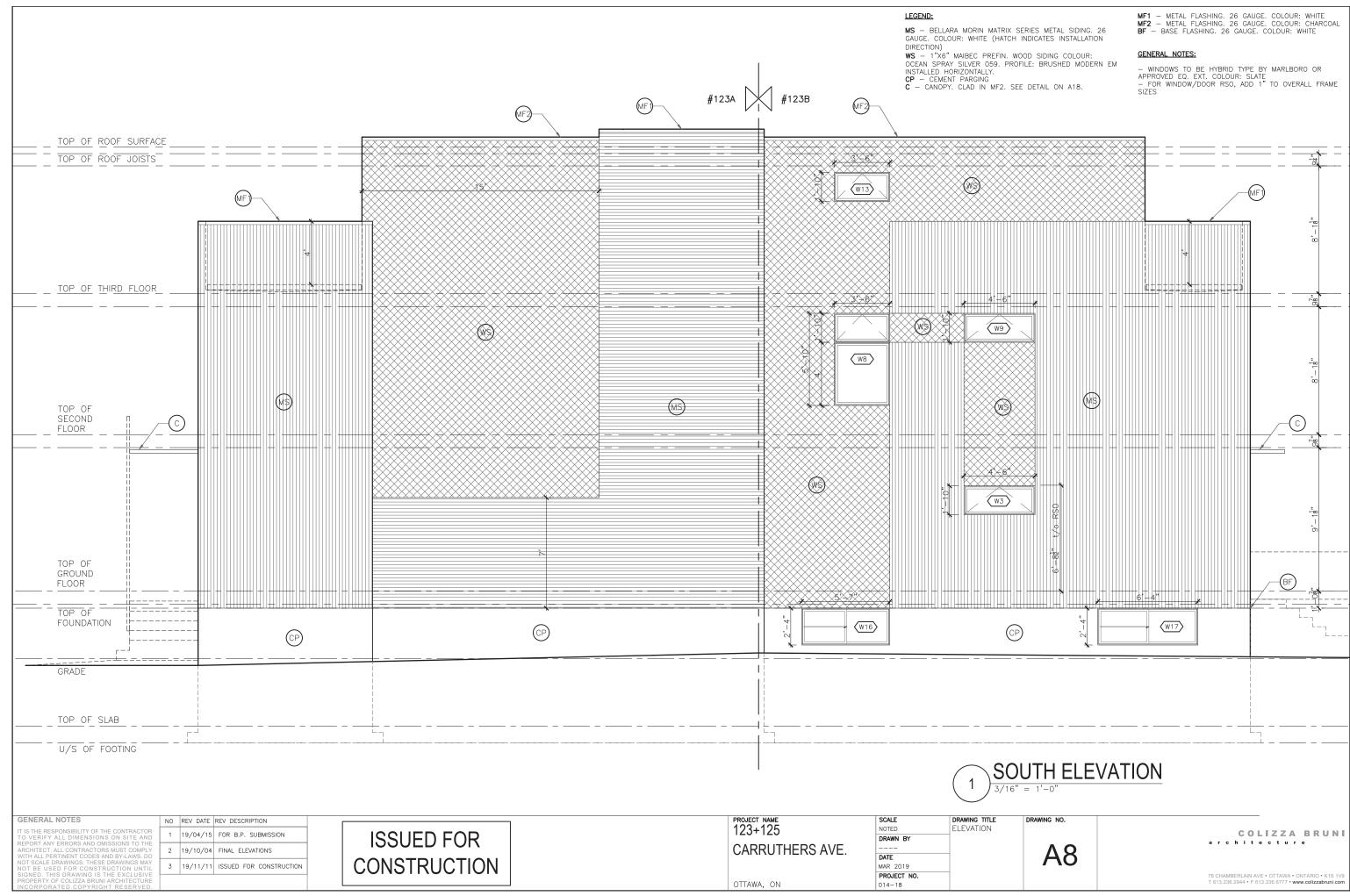
J:\2018\638-18_121 Carruthers Ave_Rplan\Final\638-18 121 Carruthers Ave_LT 16 RP35_R_F.dwg

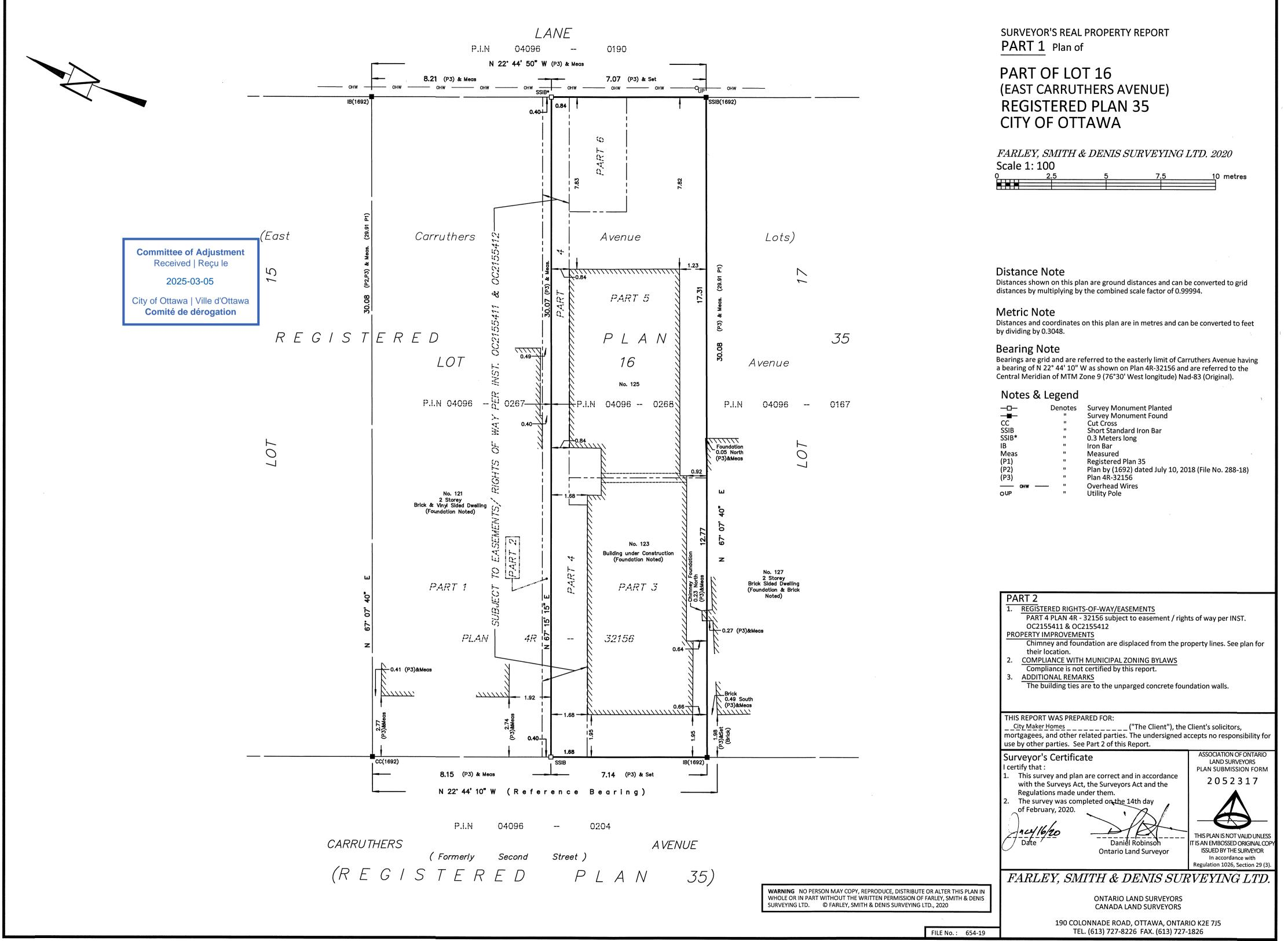
INDEX No. : 3855 FILE No. : 638-18











R 18X2

365133, 5029955

J:\2019\654-19_123+125 Carruthers Ave_Const-srpr\Final\654-19_123+125 Carruthers Ave_Const-srpr F2.dwg